Agenda

Audit & Control Committee

June 16, 2022, 8:35 a.m., Legislative Chambers

Livestreamed on Facebook

Gerace Office Building, Mayville, NY

- A. Call to Order
- B. Approval of Minutes (5/19/22)
- C. Privilege of the Floor
- 1. <u>Local Law Intro 5-22 –</u> A Local Law Amending 7-90 Providing for a Management Salary
 Plan for County Officers and Employees (re: Director of Emergency
 Services and Workplace Safety)
- 2. <u>Proposed Resolution</u> Adjust D5112-Capital Improvement Accounts
- 3. <u>Proposed Resolution</u> Amend 2022 Budget to Authorize an Equipment Purchase Using Chautauqua County American Rescue Plan Act (ARPA) Funds
- 4. <u>Proposed Resolution</u> Determinations in Relation to the Extension of South Chautauqua

 Lake Sewer District Bounds from the Hamlet of Stow to the South

 Bounds of the North Chautauqua Lake Sewer District on the West

 Side of Chautauqua Lake
- Proposed Resolution A Resolution Authorizing the Issuance of \$24,000,000 Bonds of the County of Chautauqua, New York, to Pay the Cost of the Design and Construction of an Extension of the South Chautauqua Lake Sewer District in and for said County
- 6. <u>Proposed Resolution</u> Establishment of Capital Accounts for South Chautauqua Lake Sewer District (SCLSD) Extension—Phase 2
- 7. Proposed Resolution Distribution of Mortgage Taxes
- 8. <u>Proposed Resolution</u> Authorizing 2023 Levy of Participant's Share of Chautauqua County Self Insurance Plan (Workers' Compensation) Costs
- 9. Proposed Resolution Amend 2022 Budget for Office of the Sheriff

- 10. <u>Proposed Resolution</u> Authorize Acceptance of 2022-2023 Aid to Prosecution Funds
- 11. <u>Proposed Resolution</u> Amend 2022 Budget to Implement the Emergency Services EMS
 Gear Project within the Chautauqua County American Rescue Plan
 Act (ARPA) Spending Plan
- 12. <u>Proposed Resolution</u> Amend 2022 Budget Appropriations to Include Office of Mental Health (OMH) School Based Mental Health Grant Allocation
- 13. <u>Proposed Resolution</u> Amend 2022 Adopted Budget for Mental Hygiene Department Due to Leasehold Improvements
- 14. Proposed Resolution Amend Chautauqua County Health & Human Services 2022

 Adopted Budget for National Association of County & City Health

 Officials (NACCHO) Vector Control Collaborative Mentorship

 Program Funding
- 15. <u>Proposed Resolution</u> To Accept New York State Department of Health (NYSDOH) State Indoor Radon Grants Program Funding
- 16. <u>Proposed Resolution</u> Amend 2022 Budget Appropriations to Include Additional IGT Matching Funds
- 17. <u>Proposed Resolution Environmental Assessment of Projects for 2023 2% Occupancy Tax</u>
 Projects
- 18. Other -

LOCAL LAW INTRODUCTORY NO. 5-22 CHAUTAUQUA COUNTY

A LOCAL LAW AMENDING LOCAL LAW 7-90 PROVIDING FOR A MANAGEMENT SALARY PLAN FOR COUNTY OFFICERS AND EMPLOYEES (re: DIRECTOR OF EMERGENCY SERVICES AND WORKPLACE SAFETY)

BE IT ENACTED, by the County Legislature of the County of Chautauqua, New York, as follows:

Section 1. <u>Purpose.</u>

The purpose of this Local Law is to amend the Management Salary Plan set forth in Local Law 7-90, and as amended, to set the salary for the Director of Emergency Services and Workplace Safety.

Section 2. <u>Salary Levels.</u>

The title of Director of Emergency Services and Workplace Safety shall be placed in Range 9 (\$67,272 - \$103,302) of the 2022 Management Salary Plan.

Section 3. Effective Date.

This Local Law shall become effective upon filing with the Secretary of State.

Sponsored by Legislator Scudder

DIRECTOR OF EMERGENCY SERVICES AND WORKPLACE SAFETY

<u>DISTINGUISHING FEATURES OF THE CLASS</u>: This position has dual responsibilities for administration of the County Department of Emergency Services, and oversight of the County's workforce and facilities safety programs. As Director of Emergency Services, this position is responsible for the administration, planning and daily direction of all emergency management and fire coordinator related activities for the county. In the role of oversight of the County's workforce and facilities safety programs, this position is responsible for leading and coordinating a multi-faceted approach to safety programs for Chautauqua County Government operations. The Director is appointed by and reports to the County Executive. The Director receives administrative directives from the County Legislature, County Fire Advisory Board, Office of Fire Prevention and Control and State Emergency Management Office. Does related work as required.

TYPICAL WORK ACTIVITIES:

Directing the Department of Emergency Services:

Plans programs to carry out emergency management responsibilities required by law;

Prepares the county emergency services mutual aid plan and necessary revisions thereto;

Facilitates the Emergency Medical Services Council and coordinates Emergency Medical Services issues county wide:

Organizes and supervises the effectiveness of training schools for firefighters;

Operates the Fly Car Program to assist in medical emergency response within the County;

Acts as liaison between the State Division of Safety, County Executive, Sheriff, Legislature, County Fire Advisory Board and the various fire departments within the county;

Maintains the county inventory of work force, equipment and materials;

Coordinates mutual aid responses for the various apparatus in intra-county and inter-county operations;

Works closely with the Sheriff's department to establish and maintain affective radio communications for all county fire and EMS radio frequencies.

Prepares, updates and modifies the Comprehensive and Integrated County Disaster Plan, utilizing the Hazardous Analysis and Community Vulnerability Assessment for guidance, direction and control;

Coordinates the purchase and maintenance of county owned equipment;

Coordinates evacuation plans with other State and Federal government agencies, and makes shelter arrangements with other State and local governments;

Serves as chairperson of the Local Emergency Planning committee and performs all duties of that position in accordance with their bylaws:

Assesses disaster damages, compiles disaster survey reports and oversees the process of applying for relief dollars;

Prepares budgets and submits for administrative approval;

Manages the operation of the County Training Facilities.

County Workforce Safety:

Formulates policies and procedures for safety, security and loss control programs;

Coordinates all safety training and education courses and ensures that all necessary safety training and education is provided to the workforce;

Serves as a resource in safety matters providing expertise and advice to all levels of management and departmental safety specialists/liaisons as well as chairing the safety committee;

Reviews accident and safety reports and re-inspects work areas to eliminate or control physical or environmental hazards and practices;

Investigates accidents and near-accidents and prepares reports to produce data for trend analysis to plan hazard abatement policies; Evaluates county property, buildings and equipment for risk control purposes;

Inspects work sites and facilities for hazardous conditions in light of regulatory agency specified safety parameters;

Monitors hazardous materials inventories and ensures that Material Safety Data Sheets (MSDS) are available;

Researches information from state and federal regulations and other relevant resources, relates the information to work practices, and advises departmental management of regulatory changes and requirements;

Keeps records, statistics and reports on safety training/education, accidents, sampling results, hazardous exposures, and the health and safety program;

Responsible for filing all required reports to regulatory agencies such as the Occupational Safety and health Administration (OSHA) and Public Employee Safety and Health Bureau (PESH);

Administers evacuation drills and preparedness procedures:

Investigates reports/complaints from employees and regulatory agencies regarding health and safety items to address issues and immediate hazardous conditions;

Conducts insurance investigations concerning members of the public for instances of injury or loss/damage of property while on county grounds;

Reviews and approves subcontractor safety plans.

<u>FULL PERFORMANCE KNOWLEDGE, SKILLS, ABILITIES AND PERSONAL CHARACTERISTICS</u>: Thorough knowledge of the techniques, principles and methods of public communication; Thorough knowledge of Public Employee Occupational Safety and Health Act and regulations; Thorough knowledge of the principles and practices of proper safety methods, thorough knowledge of the proper use and availability of safety equipment and materials; good knowledge of the grounds, buildings, facilities, equipment and operations used in carrying on everyday activities within County Government functions; good knowledge of management and organization methods and procedures; good knowledge of training methods and techniques; ability to maintain composure and carry out an effective program of management and coordination in times of emergency and great emotional stress; ability to speak, write and communicate ideas clearly; ability to develop a good working relationship with employees, and gain their cooperation in the establishment and maintenance of a sound safety program; ability to deal effectively both with employees and the public; ability to maintain accurate records and prepare clear and concise reports; initiative and resourcefulness; thoroughness; good judgment; physical condition commensurate with the demands of the position.

RECOMMENDED MINIMUM QUALIFICATIONS: Either:

- A. Graduation from a regionally accredited or New York State registered college or university with a Bachelor's degree and four years of experience in an occupation which shall involve the preparation of personnel and equipment in readiness to respond to disaster, military actions or fires, one year of which must have been in a supervisory capacity; OR
- B. Graduation for a regionally accredited or NYS registered college or university with an associate's degree and six years of experience as stated in A. above, two years of which must have been in a supervisory capacity; OR
- C. Graduation from a high school or possession of a high school equivalency diploma and ten years of experience as stated in A. above, five years of which must have been in a supervisory capacity;
- D. A satisfactory equivalent combination of training and experience as defined by the limits of A. through C. above.

<u>ADDITIONAL REQUIREMENT</u> – Possession, at time of application, appointment and during service in this class, of a valid New York State Class D or higher driver's license.

Adopted 5/31/2022

CHAUTAUQUA COUNTY	
RESOLUTION NO.	

TITLE: Adjust D5112-Capital Improvement Accounts

BY: Public Facilities and Audit and Control Committees:

AT THE REQUEST OF: County Executive Paul M. Wendel, Jr.:

WHEREAS, Chautauqua County's transportation system, which includes roads and bridges, is essential to everyone and it contributes to economic development, job creation and to quality of life; and

WHEREAS, New York State's fiscal year 2022-23 Budget provides \$100 Million to counties, cities, towns, and villages for a new Pave Our Pothole (POP) Program to resurface and renew the worst roadway pavement in the State; and

WHEREAS, the County of Chautauqua has an apportionment under the POP Program in the amount of \$850,351.63; and

WHEREAS the County's budget should be amended to conform to these adjustments to funding; now therefore be it

RESOLVED, That the County Executive be and hereby is authorized to execute all necessary documents on behalf of Chautauqua County with New York State, in connection with the funding; and be it further

RESOLVED, That the Director of Finance is hereby authorized and directed to make the following budgetary changes to the 2022 Adopted Budget:

ESTABLISH AND INCREASE REVENUE ACCOUNT:

D.5112.391.R350.POP

New York State Aid-NYS Aid-

Pave Our Potholes (POP)

\$850,351

INCREASE APPROPRIATION ACCOUNT:

D.5112.391.4 Contractual-Capital Improvements, Highway Improvements \$850,351

APPROVED	MESSAGE ATTACHED)
VEIOES (VEIO	WESSAGE ATTACHED)
County Executive	Date

KATHY HOCHUL Governor

MARIE THERESE DOMINGUEZ Commissioner

May 11, 2022

BRAD BENTLEY COMMISSIONER OF PUBLIC COUNTY OF CHAUTAUQUA 454 N WORK ST FALCONER NY 14733

Dear Mr. Bentley:

The enacted State fiscal year (SFY) 2022-23 Budget provides \$100 million to counties, cities, towns, and villages for a new Pave Our Potholes (POP) Program to resurface and renew the worst roadway pavements in the State. The New York State Department of Transportation (NYSDOT) will make the first SFY 2022-23 reimbursement on **July 28, 2022**. Eligible expenses for the July payment will be reimbursed for expenditures on or after April 1, 2022. Additional POP Program information on apportionments, program guidelines, project eligibility, and the CP75 reimbursement request form are available at: https://www.dot.ny.gov/programs/chips.

The County of Chautauqua has a SFY 2022-23 POP apportionment of \$850,351.63. POP reimbursement requests require the same supporting documentation as the CHIPS, EWR, and PAVE-NY Programs. To ensure timely reimbursement, submit requests for each project to the NYSDOT Regional Office listed below no later than **June 23, 2022**. Municipalities may e-mail their POP reimbursement request forms and supporting documentation for each project to the regional mailbox address listed below.

Jim Cuozzo
NYSDOT Regional CHIPS Representative
New York State Department of Transportation
100 Seneca Street
Buffalo, NY 14203
dot.sm.r05.CHIPS@dot.ny.gov

If you have any questions, please contact Jim Cuozzo at 716-847-3883.

Respectfully yours,

Dawn Arnold

Dawn amold

Acting Director, Local Programs Bureau

CHAUTAUQUA COUNTY	
RESOLUTION NO	

TITLE: Amend 2022 Budget to Authorize an Equipment Purchase Using Chautauqua

County American Rescue Plan Act (ARPA) Funds

BY: Public Facilities and Audit & Control Committees:

AT THE REQUEST OF: County Executive Paul M. Wendel, Jr.:

WHEREAS, President Biden signed into law the American Rescue Plan Act (ARPA) on March 11, 2021, and this legislation contains a wide array of stimulus and recovery funding designed to ensure the nation's swift economic and public health recovery from COVID-19; and

WHEREAS, Chautauqua County received an ARPA award of \$24,649,420, and based on the Treasury Department's revenue loss formula and other guidance, all of the award is available for general county spending; and

WHEREAS, an ARPA working group consisting of the County Executive, several legislators, and several department heads worked for many months to create an ARPA Spending Plan (Plan) consisting of priority projects to address the key strategic categories as defined by the Department of Treasury, to be sustainable, and to have a County-wide impact; and

WHEREAS, the Plan, consisting of the priority projects, was thoroughly reviewed by the ARPA working group, the County Executive, and the County Legislature and was adopted pursuant to Resolution No. 202-21; and

WHEREAS, ARPA award funding is available for projects in addition to the priority projects within the Plan because actual expenditures for some of the priority projects will be less than anticipated; and

WHEREAS, the Buildings and Grounds Division of the Chautauqua County Department of Public Facilities needs to replace a "box" truck that that is used for many purposes, including transporting equipment and supplies to facilitate the County's response to the COVID-19 pandemic; and

WHEREAS, budget amendments are necessary to authorize spending for the truck; now therefore be it

RESOLVED, That the purchase of a "box" truck be added to the Plan; and be it further

RESOLVED, That the Director of Finance is hereby authorized and directed to make the following changes to the 2022 Adopted Budget:

INCREASE APPROPRIATION ACCOUNT:

A.1620.---.2 Equipment—Buildings & Grounds \$141,000

ESTABLISH & INCREASE REVENUE ACCOUNT:

A.1620.----.R408.9ARP Federal Aid—Oth Fed Aid: ARPA \$141,000

APPROVED	
VETOES (VETO	MESSAGE ATTACHED)
County Executive	Date

TW	6/3	122
1 77	U/J	122

CHAUTAUQUA COUNTY RESOLUTION NO.

TITLE:

Determinations in Relation to the Extension of South Chautauqua Lake Sewer District Bounds from the Hamlet of Stow to the South Bounds of the North Chautauqua Lake Sewer District on the West

Side of Chautauqua Lake

BY: Public Facilities and Audit and Control Committees:

AT THE REQUEST OF: County Executive Paul M. Wendel, Jr. and Legislature Chairman Pierre E. Chagnon

WHEREAS, the Chautauqua County Legislature adopted Resolution 139-22 calling a public hearing for the purpose of considering a proposal to extend South Chautauqua Lake Sewer District (SCLSD) bounds along the west side of Chautauqua Lake to the southern bounds of the North Chautauqua Lake Sewer District (NCLSD); and

WHEREAS, notice of said public hearing was duly published and mailed as required by law and the public hearing was held at the Legislative Chambers, Gerace Office Building, Mayville, New York on June 22, 2022 at 6:35 PM, prevailing time; and

WHEREAS, the Legislature has duly considered the Map, Plan and Report filed with it by the County Sewer Agency dated April 18, 2022 relating to the proposed extension of the SCLSD bounds (Map, Plan and Report), as well as the testimony and other information received by it at the public hearing and otherwise; now therefore be it

RESOLVED, Upon the Map, Plan and Report and other data filed with it, the Legislature hereby determines in accordance with County Law §§274 and 256:

- 1. The proposed facilities for the extension of SCLSD bounds are satisfactory and sufficient.
- 2. All of the property and property owners within the proposed SCLSD boundary extension are benefitted thereby.
- 3. All of the property and property owners benefitted are included within the limits of the proposed SCLSD boundary extension.
- 4. It is in the public interest to extend the SCLSD as proposed.
- 5. The zones of assessment within the area of the proposed extension of the SCLSD and the allocation of the costs of the facilities thereto represent as nearly as may be the proportionate amount of benefit which the several lots and parcels of land situate in such zones will derive therefrom.
- 6. The proportion of the cost of the system of the original District to be included in the cost of the extension shall be zero.

and be it further

APPR	ROVED			
VET(DES (VET	O MES	SAGE ATT.	ACHEI
VETO	DES (VET	O MES	SAGE ATT.	ACHEI

RESOLVED, That the extension of SCLSD bounds to the southern bounds of the NCLSD as described in the Map, Plan and Report and in the Notice of Public Hearing and the construction of the improvements described in the Map, Plan and Report for a maximum amount to be expended of \$24,000,000 are hereby approved; and be it further

RESOLVED, That the establishment of the initial zones of assessment within the area of the proposed extension of the Districts and the initial allocation of the costs of the facilities as between said zones of assessment as described in the Map, Plan and Report and in the Notice of Public Hearing are hereby approved; and be it further

RESOLVED, That to the extent that the cost of the improvements and the expense of operation and maintenance are not paid from the revenues of the SCLSD, they shall be assessed in proportion as nearly as may be to the benefit which each lot or parcel in the SCLSD will derive therefrom; and be it further

RESOLVED, That this resolution is subject to permissive referendum pursuant to County Law §§ 101, 102, 256, 257, and 274 and the Clerk of the Legislature is directed to cause a notice to be published at least once in the official newspapers of the County within ten (10) days after the adoption of this resolution, such notice to contain the number, date of adoption, a true copy of the resolution and a statement that such resolution is subject to a permissive referendum, and the Clerk of the Legislature is further directed to prepare and have available for distribution proper forms for such petition; and be it further

RESOLVED, That in the event no valid petition requesting a referendum vote is filed and the time for doing so has expired, or if a referendum vote is held and the SCLSD extension is approved, the Clerk of the Legislature shall within ten days cause a certified copy of this Resolution to be recorded in the office of the County Clerk and in the office of the state department of audit and control at Albany, New York, pursuant to County Law §259.

APPROVED	
	MESSAGE ATTACHED)
County Executive	Date

TW	06/03/22	

CHAUTAUQUA COUNTY RESOLUTION NO.

TITLE: A Resolution Authorizing the Issuance of \$24,000,000 Bonds of

the County of Chautauqua, New York, to Pay the Cost of the Design and Construction of an Extension of the South Chautauqua

Lake Sewer District in and for said County

BY: Public Facilities and Audit & Control Committees:

AT THE REQUEST OF: County Executive Paul M. Wendel, Jr. and Legislature Chairman Pierre E. Chagnon:

WHEREAS, all conditions precedent to the financing of the capital project hereinafter described, including compliance with the provisions of the State Environmental Quality Review Act, have been performed; and

WHEREAS, it is now desired to authorize the financing and undertaking of such capital project; NOW THEREFORE,

BE IT RESOLVED, by the affirmative vote of not less than two-thirds of the total voting strength of the County Legislature of the County of Chautauqua, New York, as follows:

- Section 1. The design and construction of improvements for the extension of the South Chautauqua Lake Sewer District to be located in the Towns of North Harmony and Chautauqua, in and for the County of Chautauqua, New York, including installation of new facilities for the sewer extension that include gravity and/or pressure sewers, pumping stations, as well as incidental improvements and expenses in connection therewith, is hereby authorized at a maximum estimated cost of \$24,000,000.
- Section 2. It is hereby determined that the plan for the financing of the aforesaid maximum estimated cost is by the issuance of not exceeding \$24,000,000 bonds of said County hereby authorized to be issued therefore pursuant to the provisions of the Local Finance Law; provided, however, the amount of bonds to be issued shall be reduced to the extent of grants received, including estimated American Rescue Plan Act (ARPA) funds of up to \$7,045,342 set aside by the County Legislature for this project.
- Section 3. It is hereby determined that the period of probable usefulness of the aforesaid specific object or purposes is forty years, pursuant to subdivision 4 of paragraph a of Section 11.00 of the Local Finance Law.
- Section 4. Subject to the provisions of the Local Finance Law, the power to authorize the issuance of and to sell the bonds and bond anticipation notes in anticipation of the issuance and sale of the bonds herein authorized, including renewals of such notes, is hereby delegated to the Director of Finance, the chief fiscal officer. Such notes shall be of such terms, form and contents, and shall be sold in such manner, as may be prescribed by said Director of Finance, consistent with the provisions of the Local Finance Law.
- Section 5. The Direct of Finance is hereby further authorized to execute a project finance agreement, and any other agreements with the New York State Environmental Facilities Corporation, including amendments thereto, and including any instruments (or amendments thereto) in the effectuation thereof, in order to effect the financing or refinancing of the object or purpose.

APPROVED	
VETOES (VETO	MESSAGE ATTACHED)
County Executive	Date

<u>Section 6.</u> The faith and credit of said County of Chautauqua, New York, are hereby irrevocably pledged for the payment of the principal of and interest on such obligations as the same respectively become due and payable. An annual appropriation shall be made in each year sufficient to pay the principal of and interest on such obligations becoming due and payable in such year. To the extent not paid from assessments within the Extension or other sources, there shall annually be levied on all the taxable real property of said County a tax sufficient to pay the principal of and interest on such obligations as the same become due and payable.

Section 7. All other matters except as provided herein relating to the serial bonds herein authorized, including the date, denominations, maturities and interest payment dates, within the limitations prescribed herein and the manner of execution of the same, including the consolidation with other issues, and also the ability to issue bonds with substantially level or declining annual debt service, shall be determined by the Director of Finance, the chief fiscal officer of such County. Such bonds shall contain substantially the recital of validity clause provided for in Section 52.00 of the Local Finance Law, and shall otherwise be in such form and contain such recitals, in addition to those required by Section 51.00 of the Local Finance Law, as the Director of Finance shall determine consistent with the provisions of the Local Finance Law.

Section 8. The validity of such bonds and bond anticipation notes may be contested only if:

- 1) Such obligations are authorized for an object or purpose for which said County is not authorized to expend money, or
- 2) The provisions of law which should be complied with at the date of publication of this resolution are not substantially complied with, and an action, suit or proceeding contesting such validity is commenced within twenty (20) days after the date of such publication, or
 - 3) such obligations are authorized in violation of the provisions of the Constitution.
- Section 9. This resolution shall constitute a statement of official intent for purposes of Treasury Regulations Section 1.150-2. Other than as specified in this resolution, no monies are, or are reasonably expected to be, reserved, allocated on a long-term basis, or otherwise set aside with respect to the permanent funding of the objects or purposes described herein.
- Section 10. No expenditure shall be made or contract let for the purpose authorized by this bond resolution unless and until the State Comptroller shall consent to such expenditure.
- Section 11. This resolution, which takes effects immediately, shall be published in summary form in the official newspapers of Chautauqua County, together with a notice of the clerk of the County Legislature in substantially the form provided in Section 81.00 of the Local Finance Law.

ADDDOVED	
APPROVED VETOES (VETO I	MESSAGE ATTACHED)
VETOES (VETO	TESSINGE IN TINCHED,
County Executive	Date

		TW 06/03/22
	CHAUTAUQUA COUNTY RESOLUTION NO	
TITLE:	Establishment of Capital Accounts for South Chautauqua Lake Sewer District (SCLSD) Extension—Phase 2	
BY:	Public Facilities and Audit and Control Committees:	
AT THE RI	EQUEST OF: County Executive Paul M. Wendel, Jr.:	
was in the pu	EREAS, pursuant to Resolution SCLSD-June 1, the County Legislature deablic interest to extend the South Chautauqua Lake Sewer District from the south bounds of the North Chautauqua Lake Sewer District on the west side. Lake; and	e Hamlet of
WHI and	EREAS, it is appropriate to establish capital accounts for the undertaking of	of the work;
American Ro	EREAS, the financing of the work will be accomplished by a combination escue Plan Act (ARPA) funds, loan funding, and bonds, but the exact doller source is not known so the revenue budgets cannot be established at this it	ar amount of
	OLVED, That the Director of Finance is authorized and directed to establict's capital improvements, as follows:	sh accounts
ESTABLISH ESS.8130.27	ϵ	\$24,000,000
	PROVED TOES (VETO MESSAGE ATTACHED)	
v L	TODO (TELO MEDOMOE MI INCHED)	

Date

County Executive

CHAUTAUQUA COUNTY RESOLUTION NO.

TITLE: Distribution of Mortgage Taxes

County Executive

BY: Administrative Services and Audit & Control Committees:

AT THE REQUEST OF: County Executive Paul M. Wendel, Jr.:

RESOLVED, That the Clerk of the County Legislature of Chautauqua County be and hereby is authorized and directed to compute the amount of Mortgage Tax Monies due the various municipalities under Section 261 of the Tax Law and to draw the warrant or order on the Director of Finance for the distribution to said municipalities of all monies due pursuant to said act and to do all things required to be done by the Board of Legislators as required by Law:

October 1, 2021 through March 31, 2022

	TOWNS			CITIES
Arkwright	\$7,313.22		Dunkirk	\$56,281.79
Busti	\$81,712.64		Jamestown	\$124,957.9
Carroll	\$30,292.18			
Charlotte	\$4,679.26		TOTAL	\$181,239.70
Chautauqua	\$90,709.96			
Cherry Creek	\$7,319.31			
Clymer	\$11,500.53			VILLAGES
Dunkirk	\$10,918.00			
Ellery	\$73,593.92		Bemus Point	\$4,987.04
Ellicott	\$124,283.03		Brocton	\$2,638.98
Ellington	\$8,169.24		Cassadaga	\$2,498.83
French Creek	\$9,012.93		Celoron	\$9,524.87
Gerry	\$16,410.45		Falconer	\$13,782.43
Hanover	\$58,393.99		Fredonia	\$46,602.85
Harmony	\$10,279.89		Lakewood	\$24,472.23
Kiantone	\$10,152.47		Mayville	\$7,045.68
Mina	\$14,686.18		Panama	\$1,227.05
North Harmony	\$30,004.74		Sherman	\$1,577.21
Poland	\$8,930.33		Silver Creek	\$6,787.92
Pomfret	\$92,396.25		Sinclairville	\$1,163.54
Portland	\$28,980.56		Westfield	\$12,394.35
Ripley	\$13,041.16			
Sheridan	\$25,604.19			
Sherman	\$9,206.74			
Stockton	\$13,889.96		TOTAL	\$134,702.92
Villenova	\$4,884.42			
Westfield	\$33,748.71			
TOTAL	\$830,114.26			
GRAND TOTAL		\$1,146,056.88		
APPROVI	E D			

Date

CHAUTAUQUA COUNTY RESOLUTION NO. _____

TITLE: Authorizing 2023 Levy of Participant's Share of Chautauqua County Self Insurance

Plan (Workers' Compensation) Costs

BY: Administrative Services and Audit & Control Committees:

AT THE REQUEST OF: County Executive Paul M. Wendel, Jr.:

RESOLVED, That pursuant to the Workers' Compensation Law and Chautauqua County Local Law 11-79, as amended by Local Laws 1-82, 4-84, 3-89, 7-93, 4-06, 4-07, 5-14 and 4-22, the following amounts shall be apportioned in 2023 to each municipal participant, forty percent (40%) of such amounts being based on the total amount of the participant's gross wages in the proportion that the wages bear to the aggregate gross wages of all participants; and sixty percent (60%) of such amounts being based on the loss- percentile experience of the participant as provided in said plan and by the Workers' Compensation Law; and be it further

RESOLVED, That the amount set forth against the county be levied in the next tax levy and that the Self Insurance Plan be hereby directed to bill all other participants for the amounts set forth against them for the year 2023:

<u>Towns</u>				
Arkwright	\$24,342.29	Harmony	\$39,903.21	
Busti	\$12,993.71	Kiantone	\$3,693.04	
Carroll	\$8,641.77	Mina	\$9,705.35	
Charlotte	\$5,367.87	N Harmony	\$37,323.03	
Chautauqua	\$12,145.77	Poland	\$36,555.09	
Cherry Creek	\$10,755.81	Pomfret	\$68,007.28	
Clymer	\$3,403.02	Portland	\$34,052.89	
Dunkirk	\$4,542.31	Ripley	\$24,799.26	
Ellery	\$14,969.70	Sheridan	\$30,393.31	
Ellicott	\$84,711.03	Sherman	\$10,223.58	
Ellington	\$8,185.87	Stockton	\$8,161.94	
French Creek	\$2,675.79	Villenova	\$19,107.65	
Gerry	\$9,733.03	Westfield	\$9,120.47	
Hanover	\$27,392.29			
Subtotal Towns			\$560,906.39	
<u>Villages / Cities</u>				
Bemus Point	\$1,789.18	Panama	\$120.50	
Brocton	\$31,165.09	Sherman	\$4,103.77	
Cassadaga	\$1,705.93	Silver Creek	\$25,738.98	
Celoron	\$2,394.66	Sinclairville	\$1,192.63	
Falconer	\$6,445.32	Westfield	\$104,598.24	
Fredonia	\$191,882.37			
Lakewood	\$17,782.86	Dunkirk (City)	\$361,293.09	
Mayville	\$14,108.73	Jamestown (City)	\$946,981.39	

APPROVED	
VETOES (VETO	MESSAGE ATTACHED)
County Executive	Date

Subtotal Villages / Cities		\$1,711,302.75
Chautauqua County		\$1,722,802.86
Grand Total		\$3,995,012.00
APPROVED		
	O MESSAGE ATTACHED)	
County Executive	Date	

CHAUTAUQUA COUNTY	
RESOLUTION NO.	

TITLE: Amend 2022 Budget for Office of the Sheriff

BY: Public Safety and Audit and Control Committees:

AT THE REQUEST OF: County Executive Paul M. Wendel, Jr.:

WHEREAS, some Office of the Sheriff expenses have exceeded initial budgetary estimates; and

WHEREAS, the Office of the Sheriff will receive revenues to offset said expenses; now therefore be it

RESOLVED, That the Director of Finance is hereby authorized and directed to make the following changes to the 2022 Adopted Budget:

INCREASE APPROPRIATION ACCOUNT:

A.3110.GRNT.2 Equipment – Sheriff-Sheriff Grants

\$14,310

INCREASE REVENUE ACCOUNT:

A.3110.GRNT.R438.9BMB Federal Aid – Bomb Detection

\$14,310

APPROVED VETOES (VETO N	MESSAGE ATTACHED)
County Executive	Date

CHAUTAUQUA COUNTY RESOLUTION NO.

RESOLUTION NO			
TITLE:	Authorize Acceptance of 2022-2023 Aid to Prosecution Funds		
BY:	Public Safety and Audit and Control Committees:		
AT THE R	EQUEST OF: County Executive Paul M. Wendel, Jr.:		
amount of \$ pursuant to	EREAS, the District Attorney's Office has been awarded a grant in the 54,460.00 from the New York State Division of Criminal Justice Services its Aid to Prosecution Program ("ATP") for the period from April 1, 2022 rch 31, 2023; and		
	HEREAS, such funds are to be utilized to enhance the prosecution of violentses within Chautauqua County; and	ıt	
	EREAS, the 2022 Adopted Budget includes appropriations and funding for ow therefore be it		
New York S	ESOLVED, That the County of Chautauqua accepts the ATP grant from the State Division of Criminal Justice Services (DCJS) in the amount of for the term of April 1, 2022 to March 31, 2023 and any amendments thereto ther		
	ESOLVED, That the County Executive is hereby authorized to execute any greements with the State of New York to accept said grant and obtain these		
APPROV			
veioes	(VETO MESSAGE ATTACHED)		

Date

County Executive

CHAUTAUQUA COUNTY RESOLUTION NO	
Amend 2022 Budget to Implement the Emergency Services EMS	
Gear Project within the Chautauqua County American Rescue Plan	

BY: Public Safety and Audit & Control Committees:

Act (ARPA) Spending Plan

TITLE:

AT THE REQUEST OF: County Executive Paul M. Wendel, Jr.:

WHEREAS, President Biden signed into law the American Rescue Plan Act (ARPA) on March 11, 2021, and this legislation contains a wide array of stimulus and recovery funding designed to ensure the nation's swift economic and public health recovery from COVID-19; and

WHEREAS, Chautauqua County received an ARPA award of \$24,649,420, and based on the Treasury Department's revenue loss formula and other guidance, all of the award is available for general county spending; and

WHEREAS, an ARPA working group consisting of the County Executive, several legislators, and several department heads worked for many months to create an ARPA Spending Plan (Plan) consisting of priority projects to address the key strategic categories as defined by the Department of Treasury, to be sustainable, and to have a County-wide impact; and

WHEREAS, the Plan, consisting of the priority projects, was thoroughly reviewed by the ARPA working group, the County Executive, and the County Legislature and was adopted pursuant to Resolution No. 202-21; and

WHEREAS, the OES EMS Gear project was identified as one of the priority projects recommended in Resolution 202-21 and, pursuant to Resolution No. 291-21, funding of \$121,200 was authorized for the project; and

WHEREAS, the final price for the project is \$13,454.85 more than projected; now therefore be it

RESOLVED, That the Director of Finance is hereby authorized and directed to make the following changes to the 2022 Adopted Budget in order to complete the OES EMS Gear project:

INCREASE APPROPRIATION ACCOUNT: A.3989.EMS.2 Equipment— Emergency Services \$13,455 INCREASE REVENUE ACCOUNT: A.3989.EMS.R408.9ARP Federal Aid—Oth Fed Aid ARPA Funds \$13,455

APPROVED VETOES (VETO	MESSAGE ATTACHED)
County Executive	Date

	CHAUTAUQUA COUNTY RESOLUTION NO
TITLE:	Amend 2022 Budget Appropriations to Include Office of Mental Health (OMH) School Based Mental Health Grant Allocation
BY:	Human Services and Audit & Control Committees:
AT THE RE	EQUEST OF: County Executive Paul M. Wendel, Jr.:
Mental Healt	REAS, Chautauqua County Mental Hygiene has been awarded a School Based th Grant to be used for educational/training, billing, equipment and electronic rd expenses; and
	REAS, the grant covers the period of July 1, 2022 through December 31, 2022, and amount of funding over the term of the grant is \$150,000; and
	REAS, the grant was not included in the 2022 Adopted Budget so amendments to be needed; now therefore be it
necessary do into agreeme	DLVED, That the County Executive is authorized to execute an agreement and other cuments for the acceptance of such grant funds, and is further authorized to enter nts with various government and municipal entities, including but not limited to districts, colleges and universities; and be it further
RESC	DLVED, That the Director of Finance is hereby authorized and directed to make the

Contractual—Mental Hygiene Programs

Federal Aid—Federal Aid-Ment Hlth

\$150,000

\$150,000

following changes to the 2022 Adopted Budget:

<u>INCREASE APPROPRIATION ACCOUNT:</u>

INCREASE REVENUE ACCOUNT: A.4320.----.R449.0000 Federal A

APPROVED

County Executive

VETOES (VETO MESSAGE ATTACHED)

Date

A.4320.---.4

CHAUTAUQUA COUNTY	
RESOLUTION NO.	

TITLE: Amend 2022 Adopted Budget for Mental Hygiene Department Due to Leasehold

Improvements

BY: Human Services and Audit & Control Committees:

AT THE REQUEST OF: County Executive Paul M. Wendel, Jr.:

WHEREAS, pursuant to Resolution No. 246-21, the County entered into a lease with Agricultural Land Holdings LLC for office space in the City of Dunkirk for use by the Chautauqua County Department of Mental Hygiene (CCDMH); and

WHEREAS, pursuant to Resolution No. 136-22, the 2022 Adopted Budget was amended to add revenue and expense associated with the build out of the premises to be occupied by the CCDMH; and

WHEREAS, the appropriation amendment increased the contractual classification, but most of the build out is considered a leasehold improvement, so the appropriation amendment should increase the equipment classification; now therefore be it

RESOLVED, That the Director of Finance is hereby directed to make the following changes to the 2022 Adopted Budget:

INCREASE APPROPRIATION ACCOUNT:

A.4320.---.2 Equipment - Mental Hygiene Programs \$105,000

DECREASE APPROPRIATION ACCOUNT:

A.4320.---.4 Contractual - Mental Hygiene Programs \$105,000

APPROVED	
VETOES (VETO I	MESSAGE ATTACHED)
County Executive	Date

CHAUTAUQUA COUNTY RESOLUTION NO. ____

TITLE: Amend Chautauqua County Health & Human Services 2022 Adopted Budget for National Association of County & City Health Officials (NACCHO) Vector Control Collaborative Mentorship Program Funding

BY: Human Services and Audit & Control Committees:

AT THE REQUEST OF: County Executive Paul M. Wendel, Jr.:

WHEREAS, the Chautauqua County Department of Health and Human Services has been selected as one of two mentee sites for NACCHO's Vector Control Collaborative Mentorship Program (VCC); and

WHEREAS, this mentorship program will help to ensure that local health departments have the support necessary to start or expand vector control programs to fit their community's needs; and

WHEREAS, participants in the VCC will be awarded funding in the amount of \$10,000 for the period March 14, 2022 through July 31, 2022; and

WHEREAS, the purpose of the award is to support local health departments in improving jurisdictional capacity to prevent and respond to vector-borne threats and selected mentees will work with NACCHO and subject matter experts from the Centers for Disease Control and Prevention (CDC) of the U.S. Department of Health and Human Services throughout the program; and

WHEREAS, revenues and appropriations associated with this award were not included in the 2022 Adopted Budget; now therefore be it

RESOLVED, That A Fund Balance is appropriated as follows:

DECREASE THE USE OF FUND BALANCE:

A.----.917.0000 Unassigned Fund Balance—Unassigned Fund Balance \$ 2,568

; and be it further

RESOLVED, That the Director of Finance is authorized and directed to make the following changes to the 2022 Adopted Budget:

INCREASE REVENUE ACCOUNT:

A.4090.---- R168.9000 Departmental Income—Oth Public Health Income \$ 10,000

INCREASE APPROPRIATION ACCOUNTS:

A.40902	Equipment—Environmental Health		\$ 2,337
A.40904	Contractual—Environmental Health		\$ 5,095
		Total	\$ 7,432

APPROVED VETOES (VETO	MESSAGE ATTACHED)
County Executive	Date

CHAUTAUQUA COUNTY RESOLUTION NO.

TITLE: To Accept New York State Department of Health (NYSDOH) State

Indoor Radon Grants Program Funding

BY: Human Services and Audit & Control Committees:

AT THE REQUEST OF: County Executive Paul M. Wendel, Jr.:

WHEREAS, Chautauqua County has been awarded New York State Department of Health (NYSDOH) State Indoor Radon Grants Program funding in the amount of \$10,000 annually for the period June 1, 2022 to May 31, 2027; and

WHEREAS, the primary purpose of this funding is to conduct radon outreach and education programs designed to reduce the public health risk from exposure to indoor radon; and

WHEREAS, this program will allow the Chautauqua County Department of Health and Human Services (DHHS) to educate County residents about radon and the dangers of radon exposure, and to partner with schools, physician offices and outside agencies to provide educational materials and distribute radon detectors; and

WHEREAS, this program will allow DHHS to utilize its lead programming operations for assistance with testing and remediation suggestions; and

WHEREAS, revenues and appropriations associated with this award were not included in the 2022 Adopted Budget; now therefore be it

RESOLVED, That the County Executive is hereby authorized to enter into agreements for, and execute all necessary grant-related documents for, the above-named program, for so long as the County continues to be funded by this program; and be it further

RESOLVED, That the County Executive is hereby authorized to execute any additional documentation, amendments, or addenda necessary to effectuate County's receipt of such funds; and be it further

RESOLVED, That A Fund Balance is appropriated as follows:

DECREASE THE USE OF FUND BALANCE:

A.----.917.0000 Unassigned Fund Balance—Unassigned Fund Balance \$8,900

; and be it further

RESOLVED, That the Director of Finance is authorized and directed to make the following changes to the 2022 Adopted Budget:

INCREASE APPROPRIATION ACCOUNT:

A.4090.---.4 Contractual—Environmental Health \$1,100

INCREASE REVENUE ACCOUNT:

A.4090.----.R445.0000 Federal Aid—Other Public Health \$10,000

APPROVED	
VETOES (VETO	MESSAGE ATTACHED)
County Executive	Date

CHAUTAUQUA COUNT	Y
RESOLUTION NO	

TITLE: Amend 2022 Budget Appropriations to Include Additional IGT Matching Funds

BY: Human Services and Audit & Control Committees:

AT THE REQUEST OF: County Executive Paul M. Wendel, Jr.:

WHEREAS, for the calendar year 2020, free-standing mental health clinics operated by the Chautauqua County Department of Mental Hygiene (CCDMH) can qualify for a match of federal funds, expected to be no less than 50%, through the Intergovernmental Transfer (IGT) program; and

WHEREAS, the County must provide a local share contribution separate and apart from CCDMH operating revenues in order to qualify for the IGT match; and

WHEREAS, the County has been notified that the IGT for the calendar year 2020 is now being offered; now therefore be it

RESOLVED, That the Director of Finance is hereby authorized and directed to make the following changes to the 2022 Adopted Budget:

INCREASE APPROPRIATION ACCOUNTS:

A.61024	Contractual—Medical Assistance MMIS	\$128,384
A.43204	Contractual—Mental Hygiene Programs	<u>\$128,383</u>
	Total	\$256,767
INCREASE REVE	NUE ACCOUNT:	
A.4320R449.0	000 Federal Aid—Federal Aid-Mental Health	\$256,767

APPROVED	
	MESSAGE ATTACHED)
County Executive	Date

CHAUTAUQUA COUNTY RESOLUTION NO.

TITLE: Environmental Assessment of Projects for 2023 2% Occupancy Tax Projects

BY: Planning and Economic Development and Audit and Control Committees:

AT THE REQUEST OF: County Executive Paul M. Wendel, Jr.:

WHEREAS, the Chautauqua County Legislature requested by Resolution No. 159-22 that the Chautauqua County Department of Planning and Development ("CCDPD") conduct a New York State Environmental Quality Review ("SEQRA") for the projects approved by the Waterways Panel for funding in 2023 as set forth below and provide a report and recommendations to the County Legislature; and

WHEREAS, CCDPD and the various involved agencies have reviewed the projects consistent with SEQRA and applicable state regulations; and

WHEREAS, the CCDPD recommends that the projects that are ranked as numbers 1 through 8 on the Waterways Panel list provided below be classified as Unlisted Actions under 6 N.Y.C.R.R. Part 617.2 of the Environmental Conservation Law; and

WHEREAS, the County has caused the attached Short Environmental Assessment Forms (SEAF) to be prepared for all projects recommended to be classified as Unlisted Actions; and

WHEREAS, the County has reviewed and analyzed the SEAF for each project, and considered any relevant areas of environmental concern and probable environmental impacts of the Actions to determine if the Actions may have any significant adverse environmental effects; now, therefore be it

RESOLVED, That the County hereby finds and determines that Actions listed and identified below will not have a significant adverse environmental impact in accordance with New York State Environmental Quality Review Act, Article 8 of the New York Environmental Conservation Law, and pursuant to the implementing regulations found at 6 N.Y.C.R.R. Part 617, and accordingly, is issuing a negative declaration.

Project/Agency or Organization	Rank	Amount Requested	Amount Recommended
Clementi – Mud Creek	1	\$32,266.58	\$32,266.58
Chautauqua Escapes – Stormwater Management	2	\$30,000.00	\$30,000.00
Village of Silver Creek – Walnut Creek	3	\$30,000.00	\$30,000.00
Victoria – Stormwater Management	4	\$20,000.00	\$20,000.00
Bart's Cove – Lake Erie	5	\$21,226.43	\$21,226.43
Watershed Friendly Landscapes	6	\$29,953.35	\$29,953.35
Giacchino – Canadaway Creek	7	\$30,000.00	\$30,000.00
Montgomery – Bemus Creek	8	\$40,000.00	\$40,000.00
TOTALS		\$233,446.36	\$233,446.36

VETOES (VETO	MESSAGE ATTACHED)
County Executive	Date

Short Environmental Assessment Form Part 1 - Project Information

Instructions for Completing

Part 1 - Project Information. The applicant or project sponsor is responsible for the completion of Part 1. Responses become part of the application for approval or funding, are subject to public review, and may be subject to further verification. Complete Part 1 based on information currently available. If additional research or investigation would be needed to fully respond to any item, please answer as thoroughly as possible based on current information.

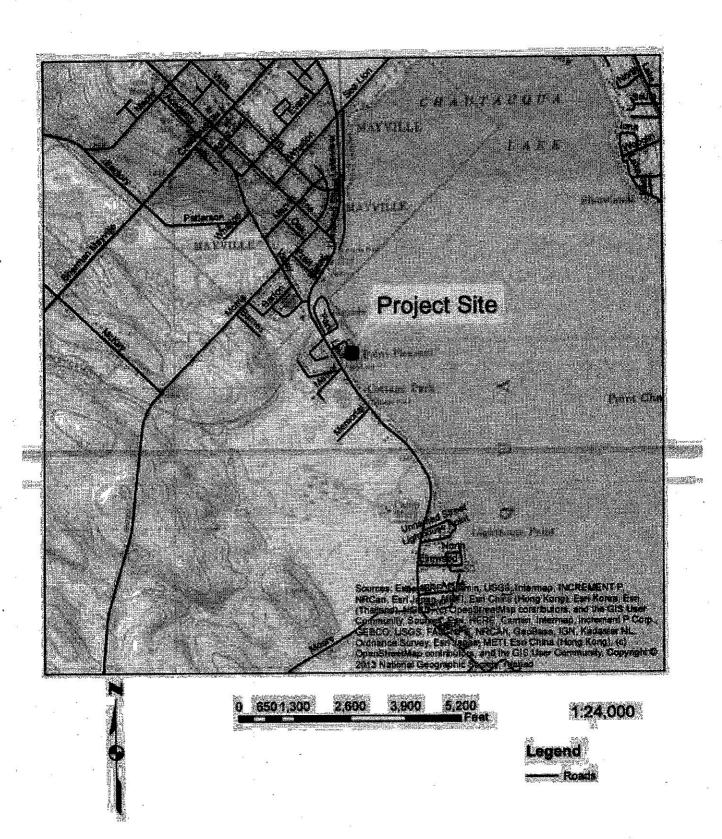
Complete all items in Part 1. You may also provide any additional information which you believe will be needed by or useful to the lead agency; attach additional pages as necessary to supplement any item.

		99000	530		1991
Part 1 - Project and Sponsor Information					
104 West Lake Road, LLC c/o Chautauqua County Soil & Water Conservation District				977676	į.
Name of Action or Project:	100			di pililari dilik	
Mud Creek Erosion and Buffer Project					
Project Location (describe, and attach a location map):					11301×10 V0
East of NYS Rout 394 along Mud Creek, Town of Chautauqua					
Brief Description of Proposed Action:					
The project involves development of 499 linear feet of "living shoreline" riparian buffer. A with their root system and filter of excess nutrients and other unwanted run-off. This will entering Mud Creek and Chautauqua Lake as well as reducing sedimentation. Approxinated stabilize erosion prone areas of the streambank.	protect t	he water quality by reduc	ing nutri	ents fr	om
Name of Applicant or Sponsor:	Telepl	Telephone: 239 598 2296 cell			
Deborah & Lou Clementi	E-Mail: debiclementi@aol.com				
Address:				00	
104 West Lake Road		32 Septimorrow/page 2010 1/20to recoverance			
City/PO:		State:	Zip C	Code:	
Mayville	New York 147				
1. Does the proposed action only involve the legislative adoption of a plan, local law, ordinance, administrative rule, or regulation? If Yes, attach a narrative description of the intent of the proposed action and the environmental resources that may be affected in the municipality and proceed to Part 2. If no, continue to question 2.				V	YES
2. Does the proposed action require a permit, approval or funding from any	other go	overnmental Agency?	ľ	O	YES
If Yes, list agency(s) name and permit or approval: An Article 15 Joint permit will be required for work on the Chautauqua Lake and Mud Crifunded by the Chautauqua County Occupancy Tax Grant Program for Lakes & Waterwa	eek shor ıys.	eline. The project is partl	ly [\
3.a. Total acreage of the site of the proposed action?		2 acres			
b. Total acreage to be physically disturbed? <u>less</u> c. Total acreage (project site and any contiguous properties) owned	s than 0	.5 acres			
or controlled by the applicant or project sponsor?		.2 acres			
4. Check all land uses that occur on, adjoining and near the proposed action.					
		Residential (suburt	oan)		
☐Forest ☐Agriculture	specify]; interitie			

NO	N/TOC	NI/A
5. Is the proposed action, a. A permitted use under the zoning regulations?	YES	N/A
		1
b. Consistent with the adopted comprehensive plan?	NO	YES
6. Is the proposed action consistent with the predominant character of the existing built or natural landscape?		
	NO	YES
7. Is the site of the proposed action located in, or does it adjoin, a state listed Critical Environmental Area?		1120
If Yes, identify:	~	
8. a. Will the proposed action result in a substantial increase in traffic above present levels?	NO	YES
The state of the s	V	
b. Are public transportation service(s) available at or near the site of the proposed action?	V	
c. Are any pedestrian accommodations or bicycle routes available on or near site of the proposed action?	V	
9. Does the proposed action meet or exceed the state energy code requirements?	NO	YES
If the proposed action will exceed requirements, describe design features and technologies:		
	~	
10. Will the proposed action connect to an existing public/private water supply?	NO	YES
		
If No, describe method for providing potable water:	~	
	770	*****
11. Will the proposed action connect to existing wastewater utilities?	NO	YES
If No, describe method for providing wastewater treatment:		
12. a. Does the site contain a structure that is listed on either the State or National Register of Historic	NO	YES
Places?	~	
b. Is the proposed action located in an archeological sensitive area?	V	
13. a. Does any portion of the site of the proposed action, or lands adjoining the proposed action, contain	NO	YES
wetlands or other waterbodies regulated by a federal, state or local agency?		~
b. Would the proposed action physically alter, or encroach into, any existing wetland or waterbody? If Yes, identify the wetland or waterbody and extent of alterations in square feet or acres:		V
The project will disturb approximately 499 Linear feet of Chautauqua Lake and Mud Creekshoreline. This part of Chautauqua		
Lake is Federally designated LUBH or Lacustrine, Unconsolidated Bottom, Permanently Flooded. Chautauqua Lake is		
designated by the NYSDEC as a Class A waterbody 14. Identify the typical habitat types that occur on, or are likely to be found on the project site. Check all that	apply:	
Shoreline Forest Agricultural/grasslands Early mid-successional	-F. F) .	
☐ Wetland ☐ Urban ☐ Suburban		
15. Does the site of the proposed action contain any species of animal, or associated habitats, listed	NO	YES
by the State or Federal government as threatened or endangered?	V	
16. Is the project site located in the 100 year flood plain?	NO	YES
		1
17. Will the proposed action create storm water discharge, either from point or non-point sources?	NO	YES
If Yes, a. Will storm water discharges flow to adjacent properties? NO YES	V	
b. Will storm water discharges be directed to established conveyance systems (runoff and storm drains)? If Yes, briefly describe: NO YES		

18. Does the proposed action include construction or other activities that result in the impoundment of	NO	YES
water or other liquids (e.g. retention pond, waste lagoon, dam)? If Yes, explain purpose and size:	V	
19. Has the site of the proposed action or an adjoining property been the location of an active or closed	NO	YES
solid waste management facility? If Yes, describe:		
20. Has the site of the proposed action or an adjoining property been the subject of remediation (ongoing or	NO	YES
completed) for hazardous waste? If Yes, describe:	~	
I AFFIRM THAT THE INFORMATION PROVIDED ABOVE IS TRUE AND ACCURATE TO THE KNOWLEDGE Applicant/sponsor name: Deborah Clemenri & Louis Clementi Date: June 2, 2022 Signature Cebrala Clementi Deborah Clementi Date: Date: Date: June 2, 2022	BEST C	F MY

Mud Creek Erosion and Suffer Project



Short Environmental Assessment Form Part 1 - Project Information

Instructions for Completing

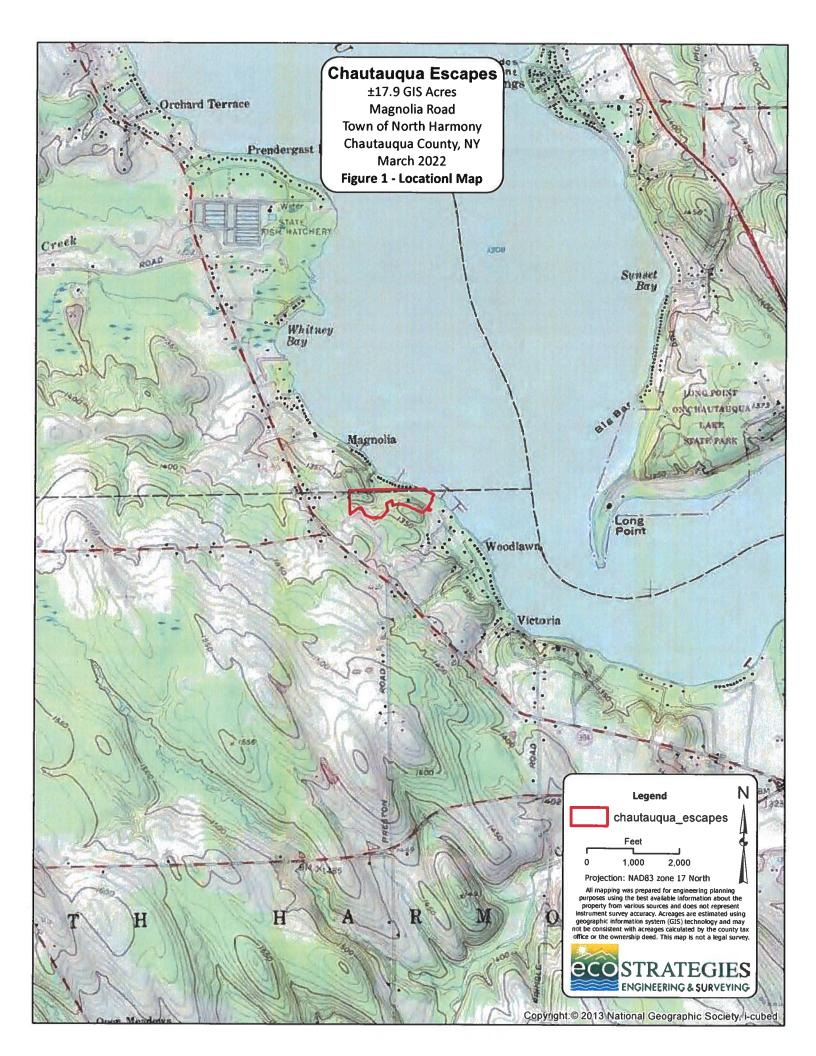
Part 1 - Project Information. The applicant or project sponsor is responsible for the completion of Part 1. Responses become part of the application for approval or funding, are subject to public review, and may be subject to further verification. Complete Part 1 based on information currently available. If additional research or investigation would be needed to fully respond to any item, please answer as thoroughly as possible based on current information.

Complete all items in Part 1. You may also provide any additional information which you believe will be needed by or useful to the lead agency; attach additional pages as necessary to supplement any item.

Part 1 - Project and Sponsor Information					
Chautauqua Escapes Association, Inc.					
Name of Action or Project:				-	
Chautauqua Escapes Stormwater Improvement Project					
Project Location (describe, and attach a location map):					
East of NYS Route 394 and south of Magnolia Road					
Brief Description of Proposed Action:					
The project is intended to utilize green infrastructure to correct chronic stormwater issue project involves the construction of 5 detention basins, improvements to 455 linear feet of diversion channel. The project is intended to reduce property damage, improve water quake.	of ephem	neral drainage channels	and 33	30 linear	feet of
Name of Applicant or Sponsor:	Telepl	none: 716-664-5603			
Chautauqua Escapes Association, Inc, C/O Ecostrategies Engineering & Surveying			niesnik	c com	
Chautauqua Escapes Association, Inc, C/O Ecostrategies Engineering & Surveying E-Mail: ajohnson@ecostrategiespllc.com					
1890 East Main Street					
City/PO:		State:	Zip	Code:	
Falconer, NY New York 147			1473	33	
1. Does the proposed action only involve the legislative adoption of a plan, lo	ocal law	, ordinance,		NO	YES
administrative rule, or regulation? If Yes, attach a narrative description of the intent of the proposed action and the environmental resources that may be affected in the municipality and proceed to Part 2. If no, continue to question 2.			that	✓	
2. Does the proposed action require a permit, approval or funding from any	other go	overnmental Agency?		NO	YES
If Yes, list agency(s) name and permit or approval: No permits are expected to be required. The project is partly funded by the Chautauqua Program for Lakes & Waterways.	County	Occupancy Tax Grant			✓
		7 acres 0 acres			
c. Total acreage (project site and any contiguous properties) owned or controlled by the applicant or project sponsor?	1	1 acres			
4. Check all land uses that occur on, adjoining and near the proposed action. ☐ Urban	ercial	☑Residential (subur):	ban)		

5. Is the proposed action, a. A permitted use under the zoning regulations?	NO	YES	N/A	
b. Consistent with the adopted comprehensive plan?		H	✓	
6. Is the proposed action consistent with the predominant character of the existing built or natural	<u> </u>	NO	YES	
landscape?				
7. Is the site of the proposed action located in, or does it adjoin, a state listed Critical Environmental Ar		<u> </u>	VEC	
If Yes, identify:	ea?	NO	YES	
		\checkmark		
8. a. Will the proposed action result in a substantial increase in traffic above present levels?		NO	YES	
		✓		
b. Are public transportation service(s) available at or near the site of the proposed action?		V		
c. Are any pedestrian accommodations or bicycle routes available on or near site of the proposed act	ion?	7	Ħ	
9. Does the proposed action meet or exceed the state energy code requirements?		NO	YES	
If the proposed action will exceed requirements, describe design features and technologies:		✓		
10. Will the proposed action connect to an existing public/private water supply?		NO	YES	
TON I I I I I I I I I I I I I I I I I I I				
If No, describe method for providing potable water:		\checkmark		
11. Will the proposed action connect to existing wastewater utilities?	\equiv	NO	MEG	
11. Will the proposed action connect to existing wastewater utilities?		NO	YES	
If No, describe method for providing wastewater treatment:		\checkmark		
12. a. Does the site contain a structure that is listed on either the State or National Register of Historic		NO	YES	
Places?				
b. Is the proposed action located in an archeological sensitive area?				
13. a. Does any portion of the site of the proposed action, or lands adjoining the proposed action, contain		NO	YES	
wetlands or other waterbodies regulated by a federal, state or local agency?		\overline{V}	П	
b. Would the proposed action physically alter, or encroach into, any existing wetland or waterbody? If Yes, identify the wetland or waterbody and extent of alterations in square feet or acres:		V	\Box	
The action is intended to manage stormwater from intense rainfall events with an existing 60 home subdivision. Ephem				
drainage channels will be improved and new diversions will be constructed to convey stormwater to 5 new detention bettereby reducing peak flows to Chautauqua Lake during intense storm events	erai_ sins,		·	
14. Identify the typical habitat types that occur on, or are likely to be found on the project site. Check al	l that a	pply:		
☐ Shoreline ☐ Forest ☐ Agricultural/grasslands ☐ Early mid-succession		rr-y.		
☐ Wetland ☐ Urban ☑ Suburban				
15. Does the site of the proposed action contain any species of animal, or associated habitats, listed	Т	NO	YES	
by the State or Federal government as threatened or endangered?		7		
16. Is the project site located in the 100 year flood plain?		_	L_	
10. 15 the project site located in the 100 year flood plant?	}	NO	YES	
17 Will the proposed action create storm water discharge sith of the sith of t	\longrightarrow	V		
17. Will the proposed action create storm water discharge, either from point or non-point sources? If Yes,	-	NO	YES	
a. Will storm water discharges flow to adjacent properties?		$ \checkmark $		
b. Will storm water discharges be directed to established conveyance systems (runoff and storm drains If Yes, briefly describe: NO YES)?			

18. Does the proposed action include construction or other activities that result in the impoundment of water or other liquids (e.g. retention pond, waste lagoon, dam)?	NO	YES
If Yes, explain purpose and size:		
Five new stormwater detention ponds will be constructed		\checkmark
19. Has the site of the proposed action or an adjoining property been the location of an active or closed	NO	YES
solid waste management facility? If Yes, describe:		
	V	LJ
20. Has the site of the proposed action or an adjoining property been the subject of remediation (ongoing or completed) for hazardous waste?	NO	YES
If Yes, describe:		
I AFFIRM THAT THE INFORMATION PROVIDED ABOVE IS TRUE AND ACCURATE TO THE KNOWLEDGE	BEST O	FMY
Applicant/sponsor name: ANDREW R. JOHNSON Date: 6/1/202	2	
Signature: R. R.	· - · · · ·	
11		



Short Environmental Assessment Form Part 1 - Project Information

Instructions for Completing

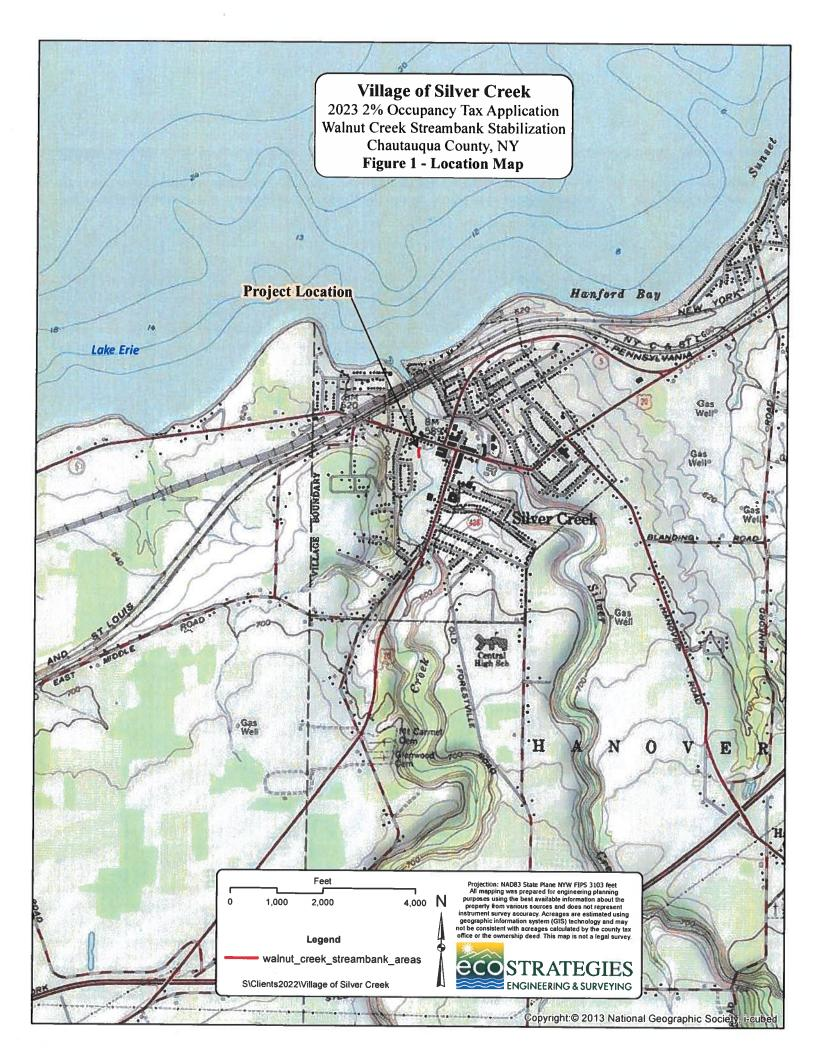
Part 1 - Project Information. The applicant or project sponsor is responsible for the completion of Part 1. Responses become part of the application for approval or funding, are subject to public review, and may be subject to further verification. Complete Part 1 based on information currently available. If additional research or investigation would be needed to fully respond to any item, please answer as thoroughly as possible based on current information.

Complete all items in Part 1. You may also provide any additional information which you believe will be needed by or useful to the lead agency; attach additional pages as necessary to supplement any item.

Part 1 - Project and Sponsor Information					
Village of Silver Creek					
Name of Action or Project:					
Walnut Creek Streambank Stabilization					
Project Location (describe, and attach a location map):					
South of NYS Route 5 along Walnut Creek and within the Village of Silver Creek					
Brief Description of Proposed Action:					
The Village Park has severe streambank erosion along Walnut Creek that is impacting the contributing sediment to Lake Erie. The proposed project involves the installation of large bendway weirs on both sides of the stream, over a distance of 300'.	he park (e stone r	grounds, basketball court, iprap along the banks and	, utilitie d	es, and	
N. CA. II. A. G.					
Name of Applicant or Sponsor:		none: 716-664-5603	716-664-5603		
/illage of Silver Creek C/O Ecostrategies Engineering & Surveying E-Mail: ajohnson@ecostrategiespllc		.com			
Address:					
1890 East Main Street					
City/PO:		State: Zip Code:			
Falconer, NY		New York	1473	3	
1. Does the proposed action only involve the legislative adoption of a plan, lo	ocal law	, ordinance,		NO	YES
administrative rule, or regulation? If Yes, attach a narrative description of the intent of the proposed action and may be affected in the municipality and proceed to Part 2. If no, continue to	the envi	ironmental resources to n 2.	hat	√	
2. Does the proposed action require a permit, approval or funding from any or	other go	overnmental Agency?		NO	YES
If Yes, list agency(s) name and permit or approval: An article 15 Joint Permit will be required. The project is partly funded by the Chautauqua County Occupancy Tax Grant Program for Lakes & Waterways.					V
3.a. Total acreage of the site of the proposed action?		4 acres			
b. Total acreage to be physically disturbed? c. Total acreage (project site and any contiguous properties) owned	s than 1.	<u>o</u> acres			
or controlled by the applicant or project sponsor?		4 acres			*. 11
4. Check all land uses that occur on, adjoining and near the proposed action. Urban Rural (non-agriculture) Industrial Comme Forest Agriculture Aquatic Other (s	ercial	☑Residential (suburb	oan)		

	-0.00		
5. Is the proposed action, a. A permitted use under the zoning regulations?	NO	YES	N/A
b. Consistent with the adopted comprehensive plan?	H	H	V
		<u> </u>	
6. Is the proposed action consistent with the predominant character of the existing built or natural landscape?		NO	YES V
			V
7. Is the site of the proposed action located in, or does it adjoin, a state listed Critical Environmental Ar If Yes, identify:	ea?	NO	YES
		V	
8. a. Will the proposed action result in a substantial increase in traffic above present levels?		NO	YES
		✓	
b. Are public transportation service(s) available at or near the site of the proposed action?		\checkmark	
c. Are any pedestrian accommodations or bicycle routes available on or near site of the proposed act	ion?	V	
9. Does the proposed action meet or exceed the state energy code requirements?		NO	YES
If the proposed action will exceed requirements, describe design features and technologies:		V	
10. Will the proposed action connect to an existing public/private water supply?		NO	YES
If No, describe method for providing potable water:		V	
		<u></u>	
11. Will the proposed action connect to existing wastewater utilities?		NO	YES
If No, describe method for providing wastewater treatment:		V	
12. a. Does the site contain a structure that is listed on either the State or National Register of Historic		NO	YES
Places? b. Is the proposed action located in an archeological sensitive area?		\checkmark	
		\checkmark	
13. a. Does any portion of the site of the proposed action, or lands adjoining the proposed action, contain	1	NO	YES
wetlands or other waterbodies regulated by a federal, state or local agency?			
b. Would the proposed action physically alter, or encroach into, any existing wetland or waterbody? If Yes, identify the wetland or waterbody and extent of alterations in square feet or acres:		\checkmark	
The action will stabilize approximately 300 linear feet of streambank along Walnut Creek.	_ [
	<u> </u>		
14. Identify the typical habitat types that occur on, or are likely to be found on the project site. Check a ✓ Shoreline ☐ Forest ☐ Agricultural/grasslands ☐ Early mid-succession		pply:	
☐ Wetland ☐ Urban ☑ Suburban			
15. Does the site of the proposed action contain any species of animal, or associated habitats, listed		NO	YES
by the State or Federal government as threatened or endangered?		<u></u>	
16. Is the project site located in the 100 year flood plain?	\longrightarrow	NO	YES
The same projections to all and the speaking plants.	-		√
17. Will the proposed action create storm water discharge, either from point or non-point sources?		NO	YES
If Yes, a. Will storm water discharges flow to adjacent properties?		✓	
b. Will storm water discharges be directed to established conveyance systems (runoff and storm drains If Yes, briefly describe:	s)?		
		- 1	

18. Does the proposed action include construction or other activities that result in the impoundment of water or other liquids (e.g. retention pond, waste lagoon, dam)?	NO	YES
If Yes, explain purpose and size:		
		Ш
19. Has the site of the proposed action or an adjoining property been the location of an active or closed solid waste management facility?	NO	YES
If Yes, describe:	✓	
20. Has the site of the proposed action or an adjoining property been the subject of remediation (ongoing or completed) for hazardous waste?	NO	YES
If Yes, describe:	$ \checkmark $	
Applicant/sponsor name: R. DOHNSON Date: Columbia Columbia		F MY



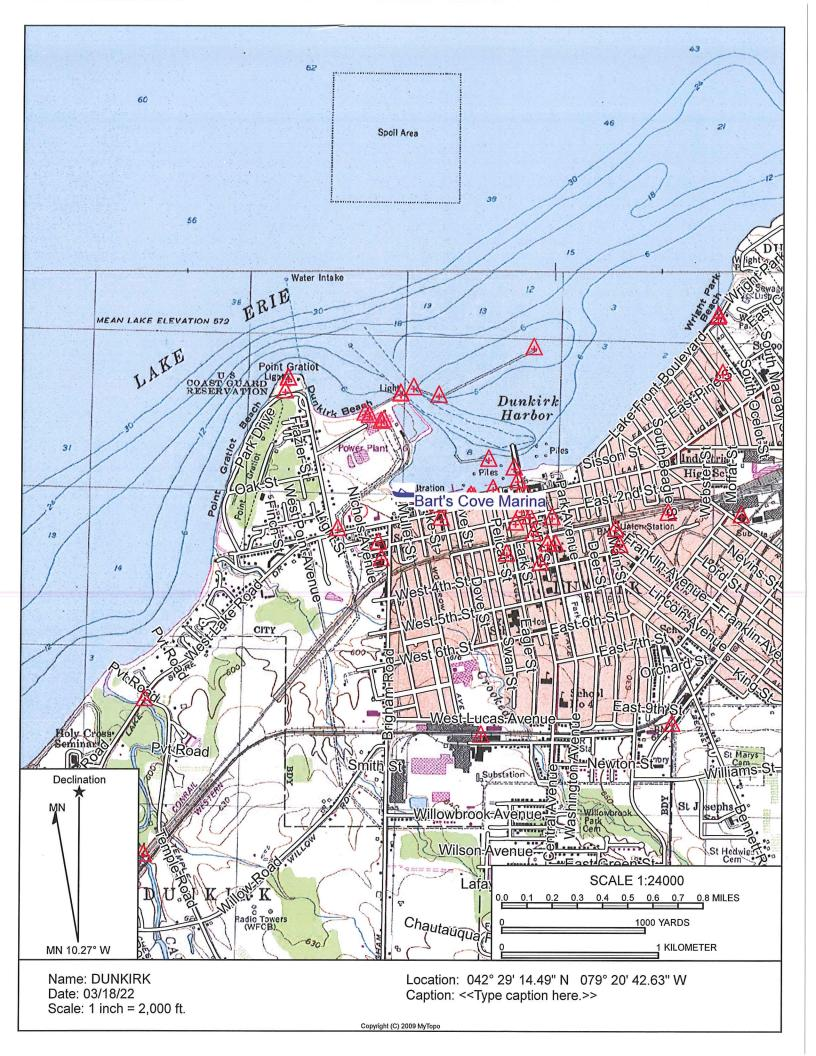
Instructions for Completing

Part 1 - Project Information. The applicant or project sponsor is responsible for the completion of Part 1. Responses become part of the application for approval or funding, are subject to public review, and may be subject to further verification. Complete Part 1 based on information currently available. If additional research or investigation would be needed to fully respond to any item, please answer as thoroughly as possible based on current information.

Part 1 - Project and Sponsor Information					
Name of Action or Project:					
Project Location (describe, and attach a location map):					
115jeot 200anon (observe), and amon a recallent map/					
Brief Description of Proposed Action:					
Name of Applicant or Sponsor:	Telepl				
	E-Mai	1:			
Address:					
City/PO:		State:	Zin	Code:	
Chy/1 G.		State.	Zip	couc.	
1. Does the proposed action only involve the legislative adoption of a plan, l	ocal law	, ordinance,		NO	YES
administrative rule, or regulation? If Yes, attach a narrative description of the intent of the proposed action and	the env	ironmental resources t	that		
may be affected in the municipality and proceed to Part 2. If no, continue to					
2. Does the proposed action require a permit, approval or funding from any If Yes, list agency(s) name and permit or approval:	other go	overnmental Agency?		NO	YES
if ites, list agency(s) name and permit of approvar:					
3.a. Total acreage of the site of the proposed action? b. Total acreage to be physically disturbed?		acres acres			
c. Total acreage (project site and any contiguous properties) owned		0.0000			
or controlled by the applicant or project sponsor?		acres			
4. Check all land uses that occur on, adjoining and near the proposed action □ Urban □ Rural (non-agriculture) □ Industrial □ Comm		□ Residential (suburt	han)		
□ Forest □ Agriculture □ Aquatic □ Other (,	uaii)		
□ Parkland		, -			

5. Is the proposed action,	NO	YES	N/A
a. A permitted use under the zoning regulations?			
b. Consistent with the adopted comprehensive plan?			
6. Is the proposed action consistent with the predominant character of the existing built or natural	1	NO	YES
landscape?			
7. Is the site of the proposed action located in, or does it adjoin, a state listed Critical Environmental Al If Yes, identify:	rea?	NO	YES
If Tes, identify.			
8. a. Will the proposed action result in a substantial increase in traffic above present levels?		NO	YES
b. Are public transportation service(s) available at or near the site of the proposed action?			
c. Are any pedestrian accommodations or bicycle routes available on or near site of the proposed ac	tion?		
9. Does the proposed action meet or exceed the state energy code requirements?		NO	YES
If the proposed action will exceed requirements, describe design features and technologies:			
10. Will the proposed action connect to an existing public/private water supply?		NO	YES
If No, describe method for providing potable water:			
11. Will the proposed action connect to existing wastewater utilities?		NO	YES
If No, describe method for providing wastewater treatment:			
12. a. Does the site contain a structure that is listed on either the State or National Register of Historic		NO	YES
Places? b. Is the proposed action located in an archeological sensitive area?			
b. is the proposed action located in an archeological sensitive area:			
13. a. Does any portion of the site of the proposed action, or lands adjoining the proposed action, contain wetlands or other waterbodies regulated by a federal, state or local agency?	n	NO	YES
b. Would the proposed action physically alter, or encroach into, any existing wetland or waterbody?	ı		
If Yes, identify the wetland or waterbody and extent of alterations in square feet or acres:			
14. Identify the typical habitat types that occur on, or are likely to be found on the project site. Check a	all that	apply:	
☐ Shoreline ☐ Forest ☐ Agricultural/grasslands ☐ Early mid-successi	ional		
☐ Wetland ☐ Urban ☐ Suburban		NO	**********
15. Does the site of the proposed action contain any species of animal, or associated habitats, listed by the State or Federal government as threatened or endangered?		NO	YES
		NO	**************
16. Is the project site located in the 100 year flood plain?		NO	YES
17. Will the proposed action create storm water discharge, either from point or non-point sources?		NO	YES
If Yes, a. Will storm water discharges flow to adjacent properties? □ NO □ YES			
b. Will storm water discharges be directed to established conveyance systems (runoff and storm drain If Yes, briefly describe:	1s)?		

18. Does the proposed action include construction or other activities that result in the impoundment of water or other liquids (e.g. retention pond, waste lagoon, dam)?	NO	YES
If Yes, explain purpose and size:		
19. Has the site of the proposed action or an adjoining property been the location of an active or closed solid waste management facility?	NO	YES
If Yes, describe:		
20. Has the site of the proposed action or an adjoining property been the subject of remediation (ongoing or completed) for hazardous waste? If Yes, describe:	NO	YES
I AFFIRM THAT THE INFORMATION PROVIDED ABOVE IS TRUE AND ACCURATE TO THE KNOWLEDGE	BEST (OF MY
Applicant/sponsor name: Date:		



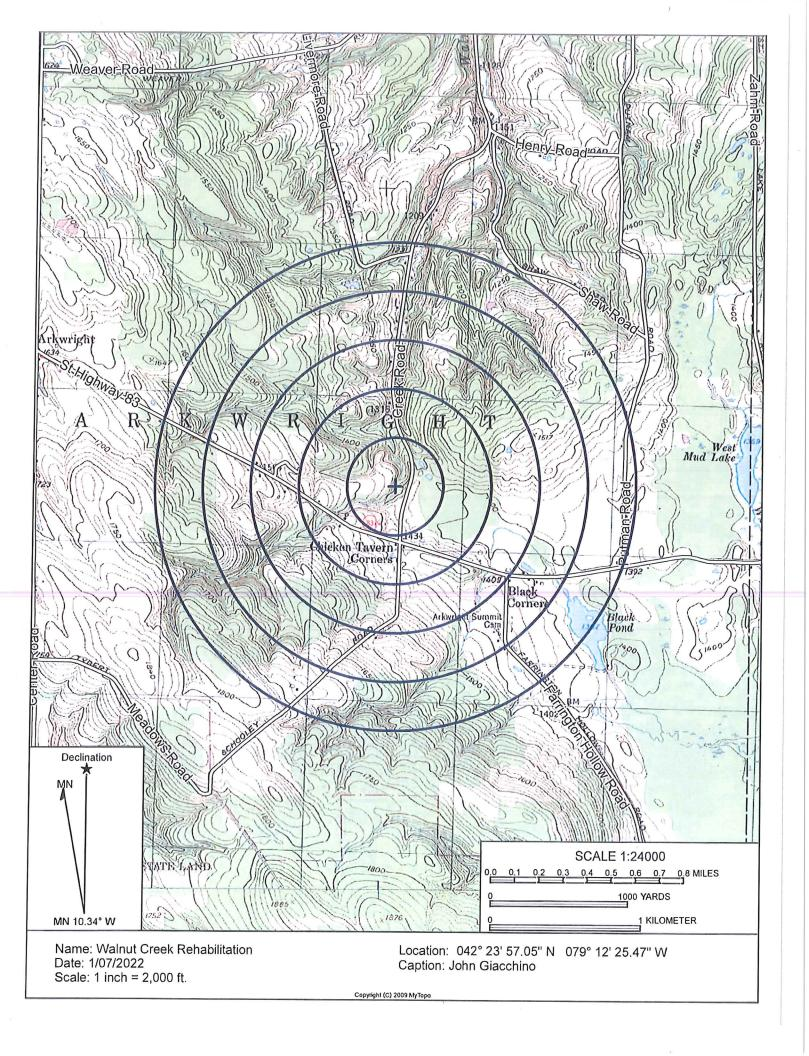
Instructions for Completing

Part 1 - Project Information. The applicant or project sponsor is responsible for the completion of Part 1. Responses become part of the application for approval or funding, are subject to public review, and may be subject to further verification. Complete Part 1 based on information currently available. If additional research or investigation would be needed to fully respond to any item, please answer as thoroughly as possible based on current information.

Part 1 - Project and Sponsor Information					
Name of Action or Project:					
Project Location (describe, and attach a location map):					
115jeot 200anon (observe), and amon a recallent map/					
Brief Description of Proposed Action:					
Name of Applicant or Sponsor:	Telepl				
	E-Mai	1:			
Address:					
City/PO:		State:	Zin	Code:	
Chy/1 G.		State.	Zip	couc.	
1. Does the proposed action only involve the legislative adoption of a plan, l	ocal law	, ordinance,		NO	YES
administrative rule, or regulation? If Yes, attach a narrative description of the intent of the proposed action and	the env	ironmental resources t	that		
may be affected in the municipality and proceed to Part 2. If no, continue to					
2. Does the proposed action require a permit, approval or funding from any If Yes, list agency(s) name and permit or approval:	other go	overnmental Agency?		NO	YES
if ites, list agency(s) name and permit of approvar:					
3.a. Total acreage of the site of the proposed action? b. Total acreage to be physically disturbed?		acres acres			
c. Total acreage (project site and any contiguous properties) owned		0.0000			
or controlled by the applicant or project sponsor?		acres			
4. Check all land uses that occur on, adjoining and near the proposed action □ Urban □ Rural (non-agriculture) □ Industrial □ Comm		□ Residential (suburt	han)		
□ Forest □ Agriculture □ Aquatic □ Other (,	uaii)		
□ Parkland		, -			

5. Is the proposed action,	NO	YES	N/A
a. A permitted use under the zoning regulations?			
b. Consistent with the adopted comprehensive plan?			
6. Is the proposed action consistent with the predominant character of the existing built or natural	1	NO	YES
landscape?			
7. Is the site of the proposed action located in, or does it adjoin, a state listed Critical Environmental Al If Yes, identify:	rea?	NO	YES
If Tes, identify.			
8. a. Will the proposed action result in a substantial increase in traffic above present levels?		NO	YES
b. Are public transportation service(s) available at or near the site of the proposed action?			
c. Are any pedestrian accommodations or bicycle routes available on or near site of the proposed ac	tion?		
9. Does the proposed action meet or exceed the state energy code requirements?		NO	YES
If the proposed action will exceed requirements, describe design features and technologies:			
10. Will the proposed action connect to an existing public/private water supply?		NO	YES
If No, describe method for providing potable water:			
11. Will the proposed action connect to existing wastewater utilities?		NO	YES
If No, describe method for providing wastewater treatment:			
12. a. Does the site contain a structure that is listed on either the State or National Register of Historic		NO	YES
Places? b. Is the proposed action located in an archeological sensitive area?			
b. is the proposed action located in an archeological sensitive area:			
13. a. Does any portion of the site of the proposed action, or lands adjoining the proposed action, contain wetlands or other waterbodies regulated by a federal, state or local agency?	n	NO	YES
b. Would the proposed action physically alter, or encroach into, any existing wetland or waterbody?	ı		
If Yes, identify the wetland or waterbody and extent of alterations in square feet or acres:			
14. Identify the typical habitat types that occur on, or are likely to be found on the project site. Check a	all that	apply:	
☐ Shoreline ☐ Forest ☐ Agricultural/grasslands ☐ Early mid-successi	ional		
☐ Wetland ☐ Urban ☐ Suburban		NO	**********
15. Does the site of the proposed action contain any species of animal, or associated habitats, listed by the State or Federal government as threatened or endangered?		NO	YES
		NO	***************
16. Is the project site located in the 100 year flood plain?		NO	YES
17. Will the proposed action create storm water discharge, either from point or non-point sources?		NO	YES
If Yes, a. Will storm water discharges flow to adjacent properties? □ NO □ YES			
b. Will storm water discharges be directed to established conveyance systems (runoff and storm drain If Yes, briefly describe:	1s)?		

18. Does the proposed action include construction or other activities that result in the impoundment of water or other liquids (e.g. retention pond, waste lagoon, dam)?	NO	YES
If Yes, explain purpose and size:		
19. Has the site of the proposed action or an adjoining property been the location of an active or closed	NO	YES
solid waste management facility? If Yes, describe:		
20. Has the site of the proposed action or an adjoining property been the subject of remediation (ongoing or completed) for hazardous waste?	NO	YES
If Yes, describe:	-	
I AFFIRM THAT THE INFORMATION PROVIDED ABOVE IS TRUE AND ACCURATE TO THE KNOWLEDGE	BEST (OF MY
Applicant/sponsor name: Date:		



Instructions for Completing

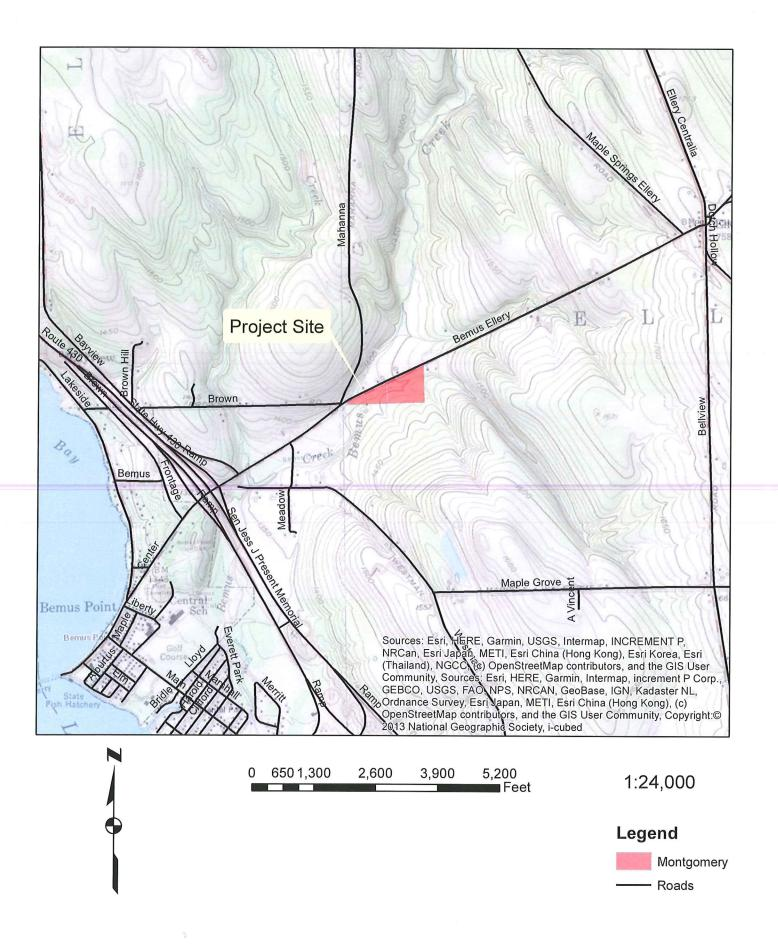
Part 1 - Project Information. The applicant or project sponsor is responsible for the completion of Part 1. Responses become part of the application for approval or funding, are subject to public review, and may be subject to further verification. Complete Part 1 based on information currently available. If additional research or investigation would be needed to fully respond to any item, please answer as thoroughly as possible based on current information.

Part 1 - Project and Sponsor Information					
Name of Action or Project:					
Project Location (describe, and attach a location map):					
115jeot 200anon (observe), and amon a recallent map/					
Brief Description of Proposed Action:					
Name of Applicant or Sponsor:	Telepl				
	E-Mai	1:			
Address:					
City/PO:		State:	Zin	Code:	
Chy/1 G.		State.	Zip	couc.	
1. Does the proposed action only involve the legislative adoption of a plan, l	ocal law	, ordinance,		NO	YES
administrative rule, or regulation? If Yes, attach a narrative description of the intent of the proposed action and	the env	ironmental resources t	that		
may be affected in the municipality and proceed to Part 2. If no, continue to					
2. Does the proposed action require a permit, approval or funding from any If Yes, list agency(s) name and permit or approval:	other go	overnmental Agency?		NO	YES
if ites, list agency(s) name and permit of approvar:					
3.a. Total acreage of the site of the proposed action? b. Total acreage to be physically disturbed?		acres acres			
c. Total acreage (project site and any contiguous properties) owned		0.0000			
or controlled by the applicant or project sponsor?		acres			
4. Check all land uses that occur on, adjoining and near the proposed action □ Urban □ Rural (non-agriculture) □ Industrial □ Comm		□ Residential (suburt	han)		
□ Forest □ Agriculture □ Aquatic □ Other (,	uaii)		
□ Parkland		, -			

5. Is the proposed action,	NO	YES	N/A
a. A permitted use under the zoning regulations?			
b. Consistent with the adopted comprehensive plan?			
6. Is the proposed action consistent with the predominant character of the existing built or natural	1	NO	YES
landscape?			
7. Is the site of the proposed action located in, or does it adjoin, a state listed Critical Environmental Al If Yes, identify:	rea?	NO	YES
If Tes, identify.			
8. a. Will the proposed action result in a substantial increase in traffic above present levels?		NO	YES
b. Are public transportation service(s) available at or near the site of the proposed action?			
c. Are any pedestrian accommodations or bicycle routes available on or near site of the proposed ac	tion?		
9. Does the proposed action meet or exceed the state energy code requirements?		NO	YES
If the proposed action will exceed requirements, describe design features and technologies:			
10. Will the proposed action connect to an existing public/private water supply?		NO	YES
If No, describe method for providing potable water:			
11. Will the proposed action connect to existing wastewater utilities?		NO	YES
If No, describe method for providing wastewater treatment:			
12. a. Does the site contain a structure that is listed on either the State or National Register of Historic		NO	YES
Places? b. Is the proposed action located in an archeological sensitive area?			
b. is the proposed action located in an archeological sensitive area:			
13. a. Does any portion of the site of the proposed action, or lands adjoining the proposed action, contain wetlands or other waterbodies regulated by a federal, state or local agency?	n	NO	YES
b. Would the proposed action physically alter, or encroach into, any existing wetland or waterbody?	ı		
If Yes, identify the wetland or waterbody and extent of alterations in square feet or acres:			
14. Identify the typical habitat types that occur on, or are likely to be found on the project site. Check a	all that	apply:	
☐ Shoreline ☐ Forest ☐ Agricultural/grasslands ☐ Early mid-successi	ional		
☐ Wetland ☐ Urban ☐ Suburban		NO	**********
15. Does the site of the proposed action contain any species of animal, or associated habitats, listed by the State or Federal government as threatened or endangered?		NO	YES
		NO	**************
16. Is the project site located in the 100 year flood plain?		NO	YES
17. Will the proposed action create storm water discharge, either from point or non-point sources?		NO	YES
If Yes, a. Will storm water discharges flow to adjacent properties? □ NO □ YES			
b. Will storm water discharges be directed to established conveyance systems (runoff and storm drain If Yes, briefly describe:	1s)?		

18. Does the proposed action include construction or other activities that result in the impoundment of water or other liquids (e.g. retention pond, waste lagoon, dam)?	NO	YES
If Yes, explain purpose and size:		
	NO	VEC
19. Has the site of the proposed action or an adjoining property been the location of an active or closed solid waste management facility?	NO	YES
If Yes, describe:		
20. Has the site of the proposed action or an adjoining property been the subject of remediation (ongoing or	NO	YES
completed) for hazardous waste? If Yes, describe:		
	DEGE (
I AFFIRM THAT THE INFORMATION PROVIDED ABOVE IS TRUE AND ACCURATE TO THE KNOWLEDGE	BEST ()F MY
Applicant/sponsor pame: Date:		

Montgomery Streambank Stabilization



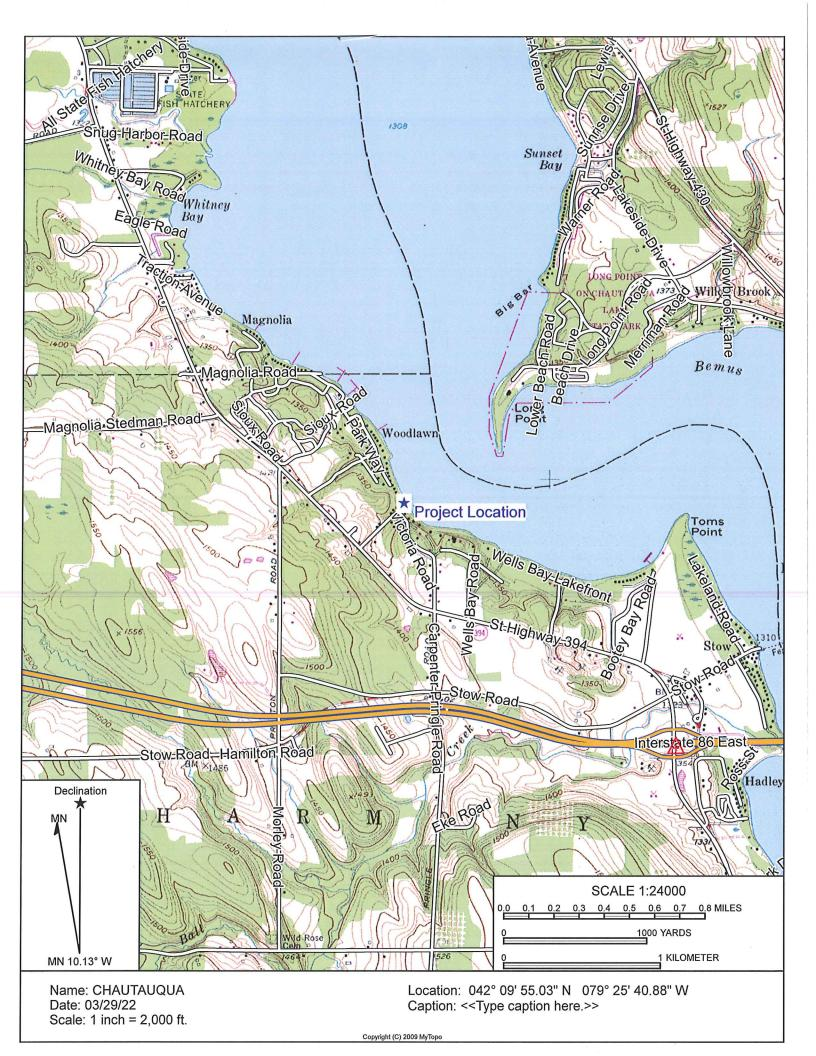
Instructions for Completing

Part 1 - Project Information. The applicant or project sponsor is responsible for the completion of Part 1. Responses become part of the application for approval or funding, are subject to public review, and may be subject to further verification. Complete Part 1 based on information currently available. If additional research or investigation would be needed to fully respond to any item, please answer as thoroughly as possible based on current information.

Part 1 - Project and Sponsor Information					
Name of Action or Project:					
Project Location (describe, and attach a location map):					
115jeot 200anon (observe), and amon a recallent map/					
Brief Description of Proposed Action:					
Name of Applicant or Sponsor:	Telepl				
	E-Mai	1:			
Address:					
City/PO:		State:	Zin	Code:	
Chy/1 G.		State.	Zip	couc.	
1. Does the proposed action only involve the legislative adoption of a plan, l	ocal law	, ordinance,		NO	YES
administrative rule, or regulation? If Yes, attach a narrative description of the intent of the proposed action and	the env	ironmental resources t	that		
may be affected in the municipality and proceed to Part 2. If no, continue to					
2. Does the proposed action require a permit, approval or funding from any If Yes, list agency(s) name and permit or approval:	other go	overnmental Agency?		NO	YES
if ites, list agency(s) name and permit of approvar:					
3.a. Total acreage of the site of the proposed action? b. Total acreage to be physically disturbed?		acres acres			
c. Total acreage (project site and any contiguous properties) owned		0.0000			
or controlled by the applicant or project sponsor?		acres			
4. Check all land uses that occur on, adjoining and near the proposed action □ Urban □ Rural (non-agriculture) □ Industrial □ Comm		□ Residential (suburt	han)		
□ Forest □ Agriculture □ Aquatic □ Other (,	uaii)		
□ Parkland		, -			

5. Is the proposed action,	NO	YES	N/A
a. A permitted use under the zoning regulations?			
b. Consistent with the adopted comprehensive plan?			
6. Is the proposed action consistent with the predominant character of the existing built or natural	1	NO	YES
landscape?			
7. Is the site of the proposed action located in, or does it adjoin, a state listed Critical Environmental Al If Yes, identify:	rea?	NO	YES
If Tes, identify.			
8. a. Will the proposed action result in a substantial increase in traffic above present levels?		NO	YES
b. Are public transportation service(s) available at or near the site of the proposed action?			
c. Are any pedestrian accommodations or bicycle routes available on or near site of the proposed ac	tion?		
9. Does the proposed action meet or exceed the state energy code requirements?		NO	YES
If the proposed action will exceed requirements, describe design features and technologies:			
10. Will the proposed action connect to an existing public/private water supply?		NO	YES
If No, describe method for providing potable water:			
11. Will the proposed action connect to existing wastewater utilities?		NO	YES
If No, describe method for providing wastewater treatment:			
12. a. Does the site contain a structure that is listed on either the State or National Register of Historic		NO	YES
Places? b. Is the proposed action located in an archeological sensitive area?			
b. is the proposed action located in an archeological sensitive area:			
13. a. Does any portion of the site of the proposed action, or lands adjoining the proposed action, contain wetlands or other waterbodies regulated by a federal, state or local agency?	n	NO	YES
b. Would the proposed action physically alter, or encroach into, any existing wetland or waterbody?	ı		
If Yes, identify the wetland or waterbody and extent of alterations in square feet or acres:			
14. Identify the typical habitat types that occur on, or are likely to be found on the project site. Check a	all that	apply:	
☐ Shoreline ☐ Forest ☐ Agricultural/grasslands ☐ Early mid-successi	ional		
☐ Wetland ☐ Urban ☐ Suburban		NO	**********
15. Does the site of the proposed action contain any species of animal, or associated habitats, listed by the State or Federal government as threatened or endangered?		NO	YES
		NO	**************
16. Is the project site located in the 100 year flood plain?		NO	YES
17. Will the proposed action create storm water discharge, either from point or non-point sources?		NO	YES
If Yes, a. Will storm water discharges flow to adjacent properties? □ NO □ YES			
b. Will storm water discharges be directed to established conveyance systems (runoff and storm drain If Yes, briefly describe:	1s)?		

18. Does the proposed action include construction or other activities that result in the impoundment of water or other liquids (e.g. retention pond, waste lagoon, dam)?	NO	YES
If Yes, explain purpose and size:		
19. Has the site of the proposed action or an adjoining property been the location of an active or closed	NO	YES
solid waste management facility?	1,0	125
If Yes, describe:		
	NO	MEG
20. Has the site of the proposed action or an adjoining property been the subject of remediation (ongoing or completed) for hazardous waste?	NO	YES
If Yes, describe:		
I A FERDING THAT THE INCORMATION PROVIDED A POVE IS TRUE AND A COURAGE TO THE	DECT (DE MAX
I AFFIRM THAT THE INFORMATION PROVIDED ABOVE IS TRUE AND ACCURATE TO THE KNOWLEDGE	BEST	JE MIY
Applicant/sponsor name: Date:		
Signature: Wound Of The		



Instructions for Completing

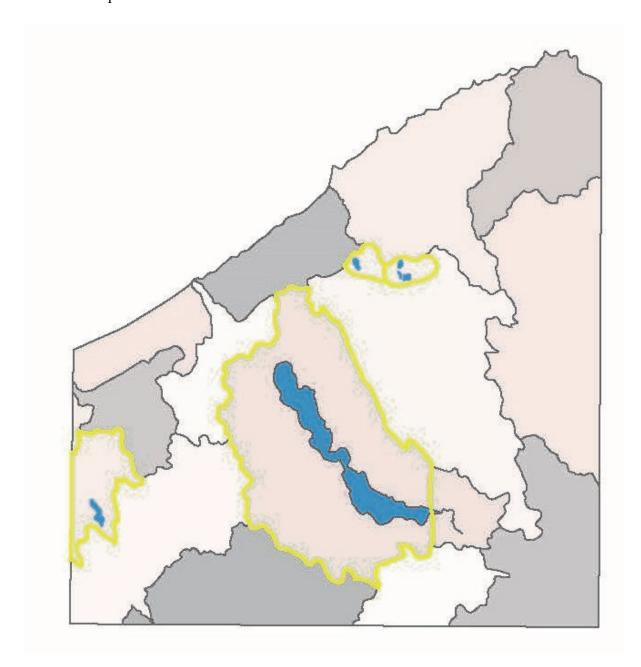
Part 1 - Project Information. The applicant or project sponsor is responsible for the completion of Part 1. Responses become part of the application for approval or funding, are subject to public review, and may be subject to further verification. Complete Part 1 based on information currently available. If additional research or investigation would be needed to fully respond to any item, please answer as thoroughly as possible based on current information.

Part 1 - Project and Sponsor Information					
Name of Action or Project:					
Project Location (describe, and attach a location map):					
115jeot 200anon (observe), and amon a recallent map/					
Brief Description of Proposed Action:					
Name of Applicant or Sponsor:	Telepl				
	E-Mai	1:			
Address:					
City/PO:		State:	Zin	Code:	
Chy/1 G.		State.	Zip	couc.	
1. Does the proposed action only involve the legislative adoption of a plan, l	ocal law	, ordinance,		NO	YES
administrative rule, or regulation? If Yes, attach a narrative description of the intent of the proposed action and	the env	ironmental resources t	that		
may be affected in the municipality and proceed to Part 2. If no, continue to					
2. Does the proposed action require a permit, approval or funding from any If Yes, list agency(s) name and permit or approval:	other go	overnmental Agency?		NO	YES
if ites, list agency(s) name and permit of approvar:					
3.a. Total acreage of the site of the proposed action? b. Total acreage to be physically disturbed?		acres acres			
c. Total acreage (project site and any contiguous properties) owned					
or controlled by the applicant or project sponsor?		acres			
4. Check all land uses that occur on, adjoining and near the proposed action □ Urban □ Rural (non-agriculture) □ Industrial □ Comm		□ Residential (suburt	han)		
□ Forest □ Agriculture □ Aquatic □ Other (,	uaii)		
□ Parkland		, -			

5. Is the proposed action,	NO	YES	N/A
a. A permitted use under the zoning regulations?			
b. Consistent with the adopted comprehensive plan?			
6. Is the proposed action consistent with the predominant character of the existing built or natural	1	NO	YES
landscape?			
7. Is the site of the proposed action located in, or does it adjoin, a state listed Critical Environmental Al If Yes, identify:	rea?	NO	YES
If Tes, identify.			
8. a. Will the proposed action result in a substantial increase in traffic above present levels?		NO	YES
b. Are public transportation service(s) available at or near the site of the proposed action?			
c. Are any pedestrian accommodations or bicycle routes available on or near site of the proposed ac	tion?		
9. Does the proposed action meet or exceed the state energy code requirements?		NO	YES
If the proposed action will exceed requirements, describe design features and technologies:			
10. Will the proposed action connect to an existing public/private water supply?		NO	YES
If No, describe method for providing potable water:			
11. Will the proposed action connect to existing wastewater utilities?		NO	YES
If No, describe method for providing wastewater treatment:			
12. a. Does the site contain a structure that is listed on either the State or National Register of Historic		NO	YES
Places? b. Is the proposed action located in an archeological sensitive area?			
b. is the proposed action located in an archeological sensitive area:			
13. a. Does any portion of the site of the proposed action, or lands adjoining the proposed action, contain wetlands or other waterbodies regulated by a federal, state or local agency?	n	NO	YES
b. Would the proposed action physically alter, or encroach into, any existing wetland or waterbody?	ı		
If Yes, identify the wetland or waterbody and extent of alterations in square feet or acres:			
14. Identify the typical habitat types that occur on, or are likely to be found on the project site. Check a	all that	apply:	
☐ Shoreline ☐ Forest ☐ Agricultural/grasslands ☐ Early mid-successi	ional		
☐ Wetland ☐ Urban ☐ Suburban		NO	**********
15. Does the site of the proposed action contain any species of animal, or associated habitats, listed by the State or Federal government as threatened or endangered?		NO	YES
		NO	**************
16. Is the project site located in the 100 year flood plain?		NO	YES
17. Will the proposed action create storm water discharge, either from point or non-point sources?		NO	YES
If Yes, a. Will storm water discharges flow to adjacent properties? □ NO □ YES			
b. Will storm water discharges be directed to established conveyance systems (runoff and storm drain If Yes, briefly describe:	1s)?		

18. Does the proposed action include construction or other activities that result in the impoundment of water or other liquids (e.g. retention pond, waste lagoon, dam)?	NO	YES
If Yes, explain purpose and size:		
19. Has the site of the proposed action or an adjoining property been the location of an active or closed	NO	YES
solid waste management facility?	110	ILS
If Yes, describe:		
	NO	MEG
20. Has the site of the proposed action or an adjoining property been the subject of remediation (ongoing or completed) for hazardous waste?	NO	YES
If Yes, describe:	-	
A PENNA MALAT MALE INCOMMATION PROVIDED A POVE IS TRAIL AND A SOUR ATE TO THE	DECE () E MAX
I AFFIRM THAT THE INFORMATION PROVIDED ABOVE IS TRUE AND ACCURATE TO THE KNOWLEDGE	BEST (JF MIY
Applicant/sponsor name: Date:		
Signature:		

a. Location Map



Short Environmental Assessment Form Part 2 - Impact Assessment

Part 2 is to be completed by the Lead Agency.

		No, or small impact may occur	Moderate to large impact may occur
1.	Will the proposed action create a material conflict with an adopted land use plan or zoning regulations?		
2.	Will the proposed action result in a change in the use or intensity of use of land?		
3.	Will the proposed action impair the character or quality of the existing community?		
4.	Will the proposed action have an impact on the environmental characteristics that caused the establishment of a Critical Environmental Area (CEA)?		
5.	Will the proposed action result in an adverse change in the existing level of traffic or affect existing infrastructure for mass transit, biking or walkway?		
6.	Will the proposed action cause an increase in the use of energy and it fails to incorporate reasonably available energy conservation or renewable energy opportunities?		
7.	Will the proposed action impact existing: a. public / private water supplies?		
	b. public / private wastewater treatment utilities?		
8.	Will the proposed action impair the character or quality of important historic, archaeological, architectural or aesthetic resources?		
9.	Will the proposed action result in an adverse change to natural resources (e.g., wetlands, waterbodies, groundwater, air quality, flora and fauna)?		
10.	Will the proposed action result in an increase in the potential for erosion, flooding or drainage problems?		
11.	Will the proposed action create a hazard to environmental resources or human health?		

Agency Use Only [If applicable]
Project:
Date:

Check this box if you have determined, based on the information and analysis above, and any supporting documentation, that the proposed action may result in one or more potentially large or significant adverse impacts and an environmental impact statement is required. Check this box if you have determined, based on the information and analysis above, and any supporting documentation, that the proposed action will not result in any significant adverse environmental impacts.		
Name of Lead Agency	Date	
Print or Type Name of Responsible Officer in Lead Agency	Title of Responsible Officer	
Signature of Responsible Officer in Lead Agency	Signature of Preparer (if different from Responsible Officer)	

Short Environmental Assessment Form Part 2 - Impact Assessment

Part 2 is to be completed by the Lead Agency.

		No, or small impact may occur	Moderate to large impact may occur
1.	Will the proposed action create a material conflict with an adopted land use plan or zoning regulations?		
2.	Will the proposed action result in a change in the use or intensity of use of land?		
3.	Will the proposed action impair the character or quality of the existing community?		
4.	Will the proposed action have an impact on the environmental characteristics that caused the establishment of a Critical Environmental Area (CEA)?		
5.	Will the proposed action result in an adverse change in the existing level of traffic or affect existing infrastructure for mass transit, biking or walkway?		
6.	Will the proposed action cause an increase in the use of energy and it fails to incorporate reasonably available energy conservation or renewable energy opportunities?		
7.	Will the proposed action impact existing: a. public / private water supplies?		
	b. public / private wastewater treatment utilities?		
8.	Will the proposed action impair the character or quality of important historic, archaeological, architectural or aesthetic resources?		
9.	Will the proposed action result in an adverse change to natural resources (e.g., wetlands, waterbodies, groundwater, air quality, flora and fauna)?		
10.	Will the proposed action result in an increase in the potential for erosion, flooding or drainage problems?		
11.	Will the proposed action create a hazard to environmental resources or human health?		

Agency Use Only [If applicable]
Project:
Date:

Check this box if you have determined, based on the information and analysis above, and any supporting documentation, that the proposed action may result in one or more potentially large or significant adverse impacts and an environmental impact statement is required. Check this box if you have determined, based on the information and analysis above, and any supporting documentation, that the proposed action will not result in any significant adverse environmental impacts.		
Name of Lead Agency	Date	
Print or Type Name of Responsible Officer in Lead Agency	Title of Responsible Officer	
Signature of Responsible Officer in Lead Agency	Signature of Preparer (if different from Responsible Officer)	

Short Environmental Assessment Form Part 2 - Impact Assessment

Part 2 is to be completed by the Lead Agency.

		No, or small impact may occur	Moderate to large impact may occur
1.	Will the proposed action create a material conflict with an adopted land use plan or zoning regulations?		
2.	Will the proposed action result in a change in the use or intensity of use of land?		
3.	Will the proposed action impair the character or quality of the existing community?		
4.	Will the proposed action have an impact on the environmental characteristics that caused the establishment of a Critical Environmental Area (CEA)?		
5.	Will the proposed action result in an adverse change in the existing level of traffic or affect existing infrastructure for mass transit, biking or walkway?		
6.	Will the proposed action cause an increase in the use of energy and it fails to incorporate reasonably available energy conservation or renewable energy opportunities?		
7.	Will the proposed action impact existing: a. public / private water supplies?		
	b. public / private wastewater treatment utilities?		
8.	Will the proposed action impair the character or quality of important historic, archaeological, architectural or aesthetic resources?		
9.	Will the proposed action result in an adverse change to natural resources (e.g., wetlands, waterbodies, groundwater, air quality, flora and fauna)?		
10.	Will the proposed action result in an increase in the potential for erosion, flooding or drainage problems?		
11.	Will the proposed action create a hazard to environmental resources or human health?		

Agency Use Only [If applicable]
Project:
Date:

Check this box if you have determined, based on the information and analysis above, and any supporting documentation, that the proposed action may result in one or more potentially large or significant adverse impacts and an environmental impact statement is required. Check this box if you have determined, based on the information and analysis above, and any supporting documentation, that the proposed action will not result in any significant adverse environmental impacts.		
Name of Lead Agency	Date	
Print or Type Name of Responsible Officer in Lead Agency	Title of Responsible Officer	
Signature of Responsible Officer in Lead Agency	Signature of Preparer (if different from Responsible Officer)	

Short Environmental Assessment Form Part 2 - Impact Assessment

Part 2 is to be completed by the Lead Agency.

		No, or small impact may occur	Moderate to large impact may occur
1.	Will the proposed action create a material conflict with an adopted land use plan or zoning regulations?		
2.	Will the proposed action result in a change in the use or intensity of use of land?		
3.	Will the proposed action impair the character or quality of the existing community?		
4.	Will the proposed action have an impact on the environmental characteristics that caused the establishment of a Critical Environmental Area (CEA)?		
5.	Will the proposed action result in an adverse change in the existing level of traffic or affect existing infrastructure for mass transit, biking or walkway?		
6.	Will the proposed action cause an increase in the use of energy and it fails to incorporate reasonably available energy conservation or renewable energy opportunities?		
7.	Will the proposed action impact existing: a. public / private water supplies?		
	b. public / private wastewater treatment utilities?		
8.	Will the proposed action impair the character or quality of important historic, archaeological, architectural or aesthetic resources?		
9.	Will the proposed action result in an adverse change to natural resources (e.g., wetlands, waterbodies, groundwater, air quality, flora and fauna)?		
10.	Will the proposed action result in an increase in the potential for erosion, flooding or drainage problems?		
11.	Will the proposed action create a hazard to environmental resources or human health?		

Agency Use Only [If applicable]
Project:
Date:

Check this box if you have determined, based on the information and analysis above, and any supporting documentation, that the proposed action may result in one or more potentially large or significant adverse impacts and an environmental impact statement is required. Check this box if you have determined, based on the information and analysis above, and any supporting documentation, that the proposed action will not result in any significant adverse environmental impacts.			
Name of Lead Agency	Date		
Print or Type Name of Responsible Officer in Lead Agency	Title of Responsible Officer		
Signature of Responsible Officer in Lead Agency	Signature of Preparer (if different from Responsible Officer)		

Short Environmental Assessment Form Part 2 - Impact Assessment

Part 2 is to be completed by the Lead Agency.

		No, or small impact may occur	Moderate to large impact may occur
1.	Will the proposed action create a material conflict with an adopted land use plan or zoning regulations?		
2.	Will the proposed action result in a change in the use or intensity of use of land?		
3.	Will the proposed action impair the character or quality of the existing community?		
4.	Will the proposed action have an impact on the environmental characteristics that caused the establishment of a Critical Environmental Area (CEA)?		
5.	Will the proposed action result in an adverse change in the existing level of traffic or affect existing infrastructure for mass transit, biking or walkway?		
6.	Will the proposed action cause an increase in the use of energy and it fails to incorporate reasonably available energy conservation or renewable energy opportunities?		
7.	Will the proposed action impact existing: a. public / private water supplies?		
	b. public / private wastewater treatment utilities?		
8.	Will the proposed action impair the character or quality of important historic, archaeological, architectural or aesthetic resources?		
9.	Will the proposed action result in an adverse change to natural resources (e.g., wetlands, waterbodies, groundwater, air quality, flora and fauna)?		
10.	Will the proposed action result in an increase in the potential for erosion, flooding or drainage problems?		
11.	Will the proposed action create a hazard to environmental resources or human health?		

Agency Use Only [If applicable]
Project:
Date:

Check this box if you have determined, based on the information and analysis above, and any supporting documentation, that the proposed action may result in one or more potentially large or significant adverse impacts and an environmental impact statement is required. Check this box if you have determined, based on the information and analysis above, and any supporting documentation, that the proposed action will not result in any significant adverse environmental impacts.			
Name of Lead Agency	Date		
Print or Type Name of Responsible Officer in Lead Agency	Title of Responsible Officer		
Signature of Responsible Officer in Lead Agency	Signature of Preparer (if different from Responsible Officer)		

Short Environmental Assessment Form Part 2 - Impact Assessment

Part 2 is to be completed by the Lead Agency.

		No, or small impact may occur	Moderate to large impact may occur
1.	Will the proposed action create a material conflict with an adopted land use plan or zoning regulations?		
2.	Will the proposed action result in a change in the use or intensity of use of land?		
3.	Will the proposed action impair the character or quality of the existing community?		
4.	Will the proposed action have an impact on the environmental characteristics that caused the establishment of a Critical Environmental Area (CEA)?		
5.	Will the proposed action result in an adverse change in the existing level of traffic or affect existing infrastructure for mass transit, biking or walkway?		
6.	Will the proposed action cause an increase in the use of energy and it fails to incorporate reasonably available energy conservation or renewable energy opportunities?		
7.	Will the proposed action impact existing: a. public / private water supplies?		
	b. public / private wastewater treatment utilities?		
8.	Will the proposed action impair the character or quality of important historic, archaeological, architectural or aesthetic resources?		
9.	Will the proposed action result in an adverse change to natural resources (e.g., wetlands, waterbodies, groundwater, air quality, flora and fauna)?		
10.	Will the proposed action result in an increase in the potential for erosion, flooding or drainage problems?		
11.	Will the proposed action create a hazard to environmental resources or human health?		

Agency Use Only [If applicable]
Project:
Date:

Check this box if you have determined, based on the information and analysis above, and any supporting documentation, that the proposed action may result in one or more potentially large or significant adverse impacts and an environmental impact statement is required. Check this box if you have determined, based on the information and analysis above, and any supporting documentation, that the proposed action will not result in any significant adverse environmental impacts.			
Name of Lead Agency	Date		
Print or Type Name of Responsible Officer in Lead Agency	Title of Responsible Officer		
Signature of Responsible Officer in Lead Agency	Signature of Preparer (if different from Responsible Officer)		

Short Environmental Assessment Form Part 2 - Impact Assessment

Part 2 is to be completed by the Lead Agency.

		No, or small impact may occur	Moderate to large impact may occur
1.	Will the proposed action create a material conflict with an adopted land use plan or zoning regulations?		
2.	Will the proposed action result in a change in the use or intensity of use of land?		
3.	Will the proposed action impair the character or quality of the existing community?		
4.	Will the proposed action have an impact on the environmental characteristics that caused the establishment of a Critical Environmental Area (CEA)?		
5.	Will the proposed action result in an adverse change in the existing level of traffic or affect existing infrastructure for mass transit, biking or walkway?		
6.	Will the proposed action cause an increase in the use of energy and it fails to incorporate reasonably available energy conservation or renewable energy opportunities?		
7.	Will the proposed action impact existing: a. public / private water supplies?		
	b. public / private wastewater treatment utilities?		
8.	Will the proposed action impair the character or quality of important historic, archaeological, architectural or aesthetic resources?		
9.	Will the proposed action result in an adverse change to natural resources (e.g., wetlands, waterbodies, groundwater, air quality, flora and fauna)?		
10.	Will the proposed action result in an increase in the potential for erosion, flooding or drainage problems?		
11.	Will the proposed action create a hazard to environmental resources or human health?		

Agency Use Only [If applicable]
Project:
Date:

Check this box if you have determined, based on the information and analysis above, and any supporting documentation, that the proposed action may result in one or more potentially large or significant adverse impacts and an environmental impact statement is required. Check this box if you have determined, based on the information and analysis above, and any supporting documentation, that the proposed action will not result in any significant adverse environmental impacts.			
Name of Lead Agency	Date		
Print or Type Name of Responsible Officer in Lead Agency	Title of Responsible Officer		
Signature of Responsible Officer in Lead Agency	Signature of Preparer (if different from Responsible Officer)		

Short Environmental Assessment Form Part 2 - Impact Assessment

Part 2 is to be completed by the Lead Agency.

		No, or small impact may occur	Moderate to large impact may occur
1.	Will the proposed action create a material conflict with an adopted land use plan or zoning regulations?		
2.	Will the proposed action result in a change in the use or intensity of use of land?		
3.	Will the proposed action impair the character or quality of the existing community?		
4.	Will the proposed action have an impact on the environmental characteristics that caused the establishment of a Critical Environmental Area (CEA)?		
5.	Will the proposed action result in an adverse change in the existing level of traffic or affect existing infrastructure for mass transit, biking or walkway?		
6.	Will the proposed action cause an increase in the use of energy and it fails to incorporate reasonably available energy conservation or renewable energy opportunities?		
7.	Will the proposed action impact existing: a. public / private water supplies?		
	b. public / private wastewater treatment utilities?		
8.	Will the proposed action impair the character or quality of important historic, archaeological, architectural or aesthetic resources?		
9.	Will the proposed action result in an adverse change to natural resources (e.g., wetlands, waterbodies, groundwater, air quality, flora and fauna)?		
10.	Will the proposed action result in an increase in the potential for erosion, flooding or drainage problems?		
11.	Will the proposed action create a hazard to environmental resources or human health?		

Agency Use Only [If applicable		
Project:		
Date:		

Check this box if you have determined, based on the information and analysis above, and any supporting documentation, that the proposed action may result in one or more potentially large or significant adverse impacts and an environmental impact statement is required. Check this box if you have determined, based on the information and analysis above, and any supporting documentation, that the proposed action will not result in any significant adverse environmental impacts.				
Name of Lead Agency	Date			
Print or Type Name of Responsible Officer in Lead Agency	Title of Responsible Officer			
Signature of Responsible Officer in Lead Agency	Signature of Preparer (if different from Responsible Officer)			